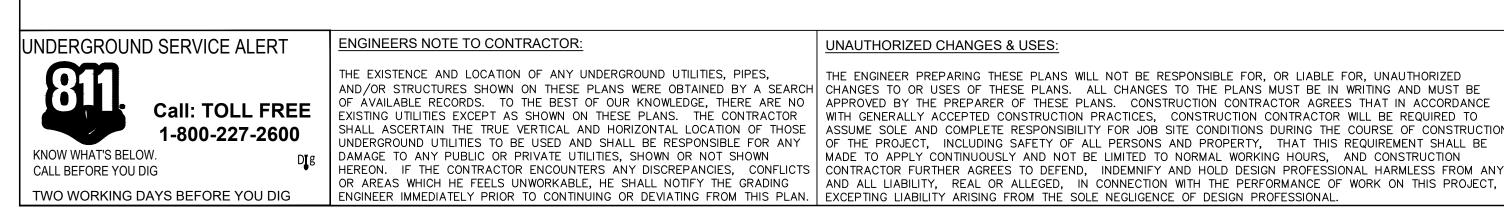
## TENTATIVE PARCEL MAP FOR 9163 CONNIE AVENUE STOCKTON, CA 95209 APN: 072-450-28 BEING A PORTION OF PARCEL 2 PARCEL MAP NO. 17-04, ACCORDING TO THE MAP THEREOF, RECORDED IN BOOK 26 OF PARCEL MAPS ATPAGES 95 IN SECTION 8, TOWNSHIP 2, NORTH, RANGE 6 EAST, M.D.B.&M.IN THE CITY OF STOCKTON, COUNTY OF SAN JOAQUIN, STATE OF CALIFORNIA

## LEGAL DESCRIPTION:

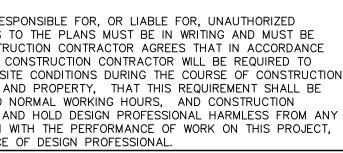
ALL THAT PORTION OF PARCELS A AND B OF PARCEL MAP NO. 87-9, ACCORDING TO THE MAP THEREOF RECORDED IN BOOK 48 OF PARCEL MAPS, AT PAGES 15 AND 16, FRESNO COUNTY RECORDS, LYING IN THE NORTHWEST QUARTER OF SECTION 21, TOWNSHIP 13 SOUTH, RANGE 21 EAST, MOUNT DIALOG BASE AND MERIDIAN, ACCORDING TO THE OFFICIAL UNITED STATES GOVERNMENT TOWNSHIP PLAT THEREOF, IN THE CITY OF CLOVIS, COUNTY OF FRESNO, STATE OF CALIFORNIA, DESCRIBED AS FOLLOWS: PORTION OF LOT 9 - LOT 1 THE LAND REFERRED TO HEREIN BELOW IS SITUATED IN THE UNINCORPORATED AREA OF SAN JOAQUIN COUNTY, IN THE COUNTY OF STOCKTON, STATE OF CALIFORNIA, AND IS DESCRIBED AS FOLLOWS: THAT PORTION OF LOT 9 AS SHOWN ON PARCEL MAP NO. 17-04, RECORDED ON DECEMBER 21, 2017 IN BOOK 26 OF PARCEL MAPS AT PAGE 95, SAN JOAQUIN COUNTY, STATE OF CALIFORNIA COMMENCING AT THE SOUTHWEST CORNER OF SAID LOT 9, SAID CORNER ALSO BEING ON THE NORTHERLY RIGHT-OF-WAY (60 FEET WIDE) LINE OF CONNIE AVENUE; THENCE NORTH 1244'44" WEST ALONG THE WEST LINE OF SAID LOT 9, A DISTANCE OF 167.88 FEET TO THE POINT OF BEGINNING; THENCE CONTINUING ALONG SAID WEST LINE, NORTH 1244'44" WEST, A DISTANCE OF 63.99 FEET; THENCE LEAVING SAID WEST LINE, SOUTH 8918'11" EAST, TO THE EAST LINE OF SAD LOT 9, A DISTANCE OF 100.19 FEET; THENCE ALONG SAID EAST LINE, SOUTH 02 28'18 EAST, A DISTANCE OF 82,33 FEET; THENCE LEAVING SAID EAST LINE, NORTH 8918'11" WEST, A DISTANCE OF 88.76 FEET TO THE POINT OF **BEGINNING;** CONTAINING AN NET AREA OF 5,880 SQUARE FEET MORE OR LESS. PORTION OF LOT 9 LOT-2 THE LAND REFERRED TO HEREIN BELOW IS SITUATED IN THE UNINCORPORATED AREA OF SAN JOAQUIN COUNTY, IN THE COUNTY OF STOCKTON, STATE OF CALIFORNIA, AND IS DESCRIBED AS FOLLOWS: THAT PORTION OF LOT 9 AS SHOWN ON PARCEL MAP NO. 17-04, RECORDED ON DECEMBER 21, 2017 IN BOOK 26 OF PARCEL MAPS AT PAGE 95, SAN JOAQUIN COUNTY, STATE OF CALIFORNIA. COMMENCING AT THE SOUTHWEST CORNER OF SAID LOT 9, SAID CORNER ALSO BEING ON THE NORTHERLY RIGHT-OF-WAY (60 FEET WIDE) LINE OF CONNIE AVENUE; THENCE NORTH 1244\*44\* WEST ALONG THE WEST LINE OF SAID LOT 9, A DISTANCE OF 94.33 FEET TO THE POINT OF BEGINNING; THENCE CONTINUING ALONG SAID WEST LINE, NORTH 1244'44" WEST, A DISTANCE OF 73.55 FEET; THENCE LEAVING SAID WEST LINE, SOUTH 8918'11" EAST, TO THE EAST LINE OF SAD LOT 9, A DISTANCE OF 88.76 FEET: THENCE ALONG SAID EAST LINE, SOUTH 0228'18 EAST, A DISTANCE OF 71,65 FEET; THENCE LEAVING SAID EAST LINE, NORTH 8918'11" WEST, A DISTANCE OF 75.62 FEET TO THE POINT OF BEGINNING; CONTAINING AN NET AREA OF 5,880 SQUARE FEET MORE OR LESS. PORTION OF LOT 9 LOT-3 THE LAND REFERRED TO HEREIN BELOW IS SITUATED IN THE UNINCORPORATED AREA OF SAN JOAQUIN COUNTY, IN THE COUNTY OF STOCKTON, STATE OF CALIFORNIA, AND IS DESCRIBED AS FOLLOWS: THAT PORTION OF LOT 9 AS SHOWN ON PARCEL MAP NO. 17-04, RECORDED ON DECEMBER 21, 2017 IN BOOK 26 OF PARCEL MAPS AT PAGE 95, SAN JOAQUIN COUNTY, STATE OF CALIFORNIA. BEGINNING AT THE SOUTHWEST CORNER OF SAD LOT 9, SAD CORNER ALSO BEING ON THE NORTHERLY RIGHT-OF-WAY (60 FEET WIDE) LINE OF CONNIE AVENUE; THENCE NORTH 124444 WEST ALONG THE WEST LINE OF SAID LOT 9, A DISTANCE OF 94.33 FEET; THENCE LEAVING SAID WEST LINE, SOUTH 8918'11" EAST, A DISTANCE OF 75.82 FEET TO A PONT OF THE EAST LINE OF SAID LOT 9; THENCE ALONG SAID EAST LINE, SOUTH 02 28'18 EAST, A DISTANCE OF 83.80 FEET TO THE NORTHERLY RIGHT-OF-WAY (60 FEET WIDE) LINE OF CONNIE AVENUE: THENCE ALONG AN ARC WITH A RADIUS OF 360.12 FEET WITH A NON-TANGENT CURVE, HAVING A CENTRAL ANGLE OF SOUTH OZ 29'31" EAST, A CENTRAL BEARING OF 0922'43", AN ARC DISTANCE OF 59.95 FEET TO THE POINT OF BEGINNING: CONTAINING AN NET AREA OF 5,880 SQUARE FEET NORSE OR LESS.

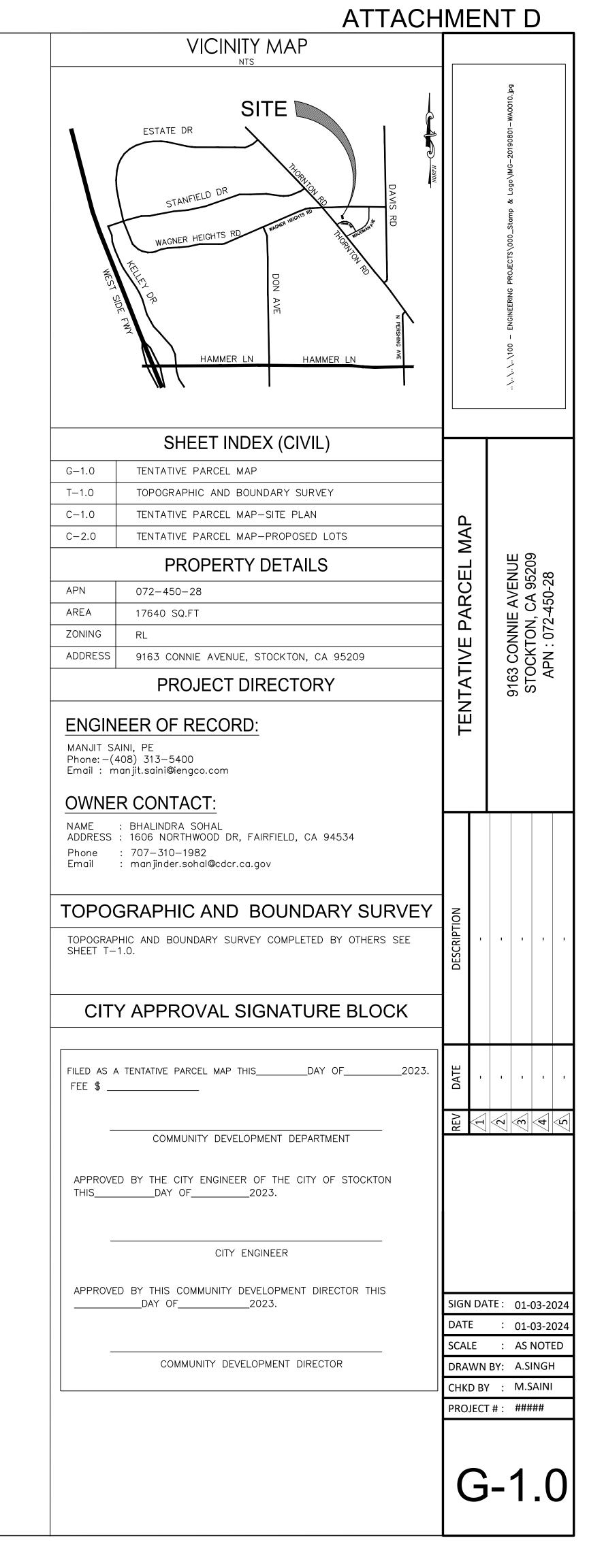


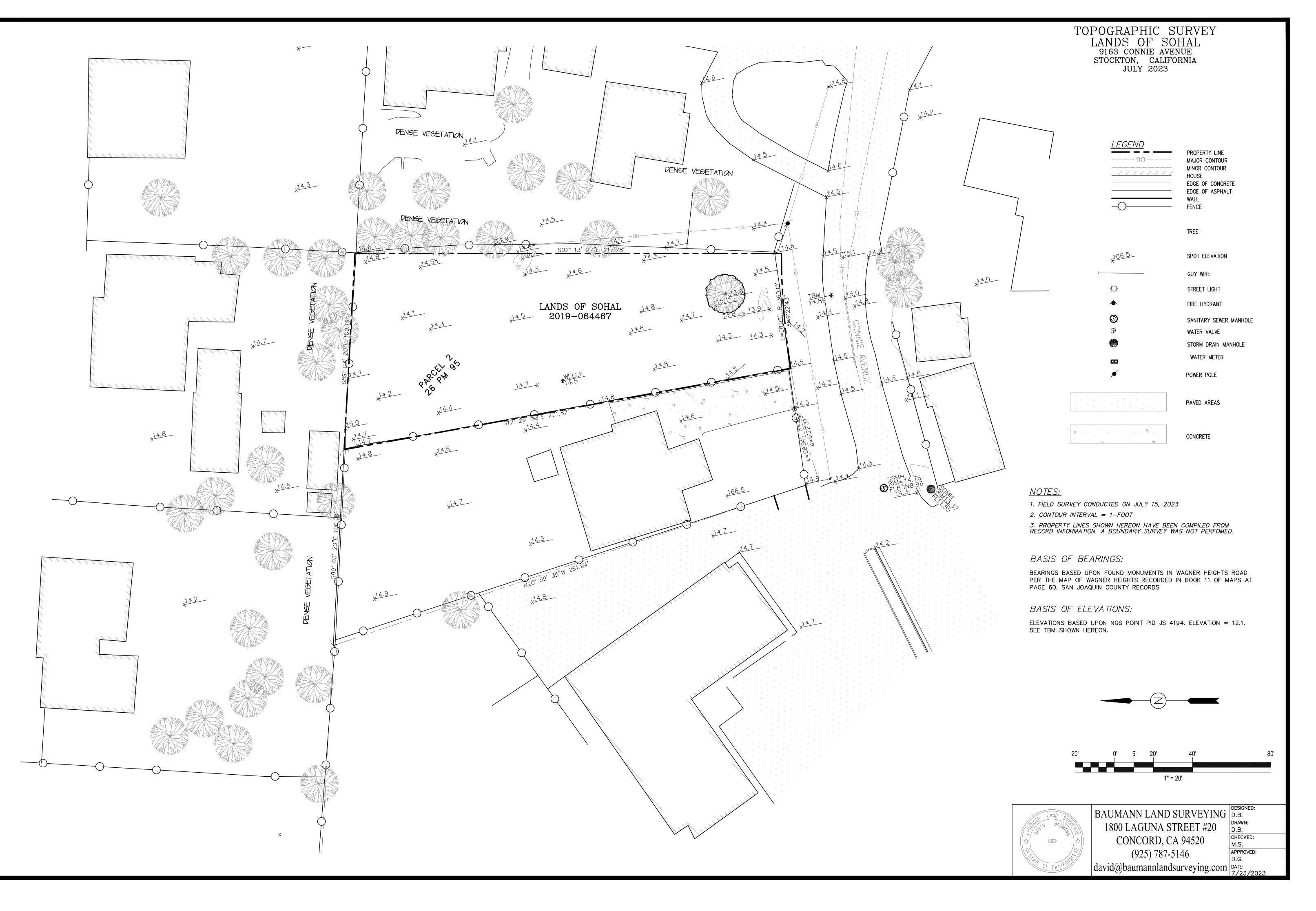
## THIS LAND IS SUBJECT TO THE FOLLOWING:

1. 8.00 FOOT WIDE EASEMENT FOR PUBLIC UTILITY PROPOSES PER BOOK 700, PAGE 177, SAN JOAQUIN COUNTY RECORDS.

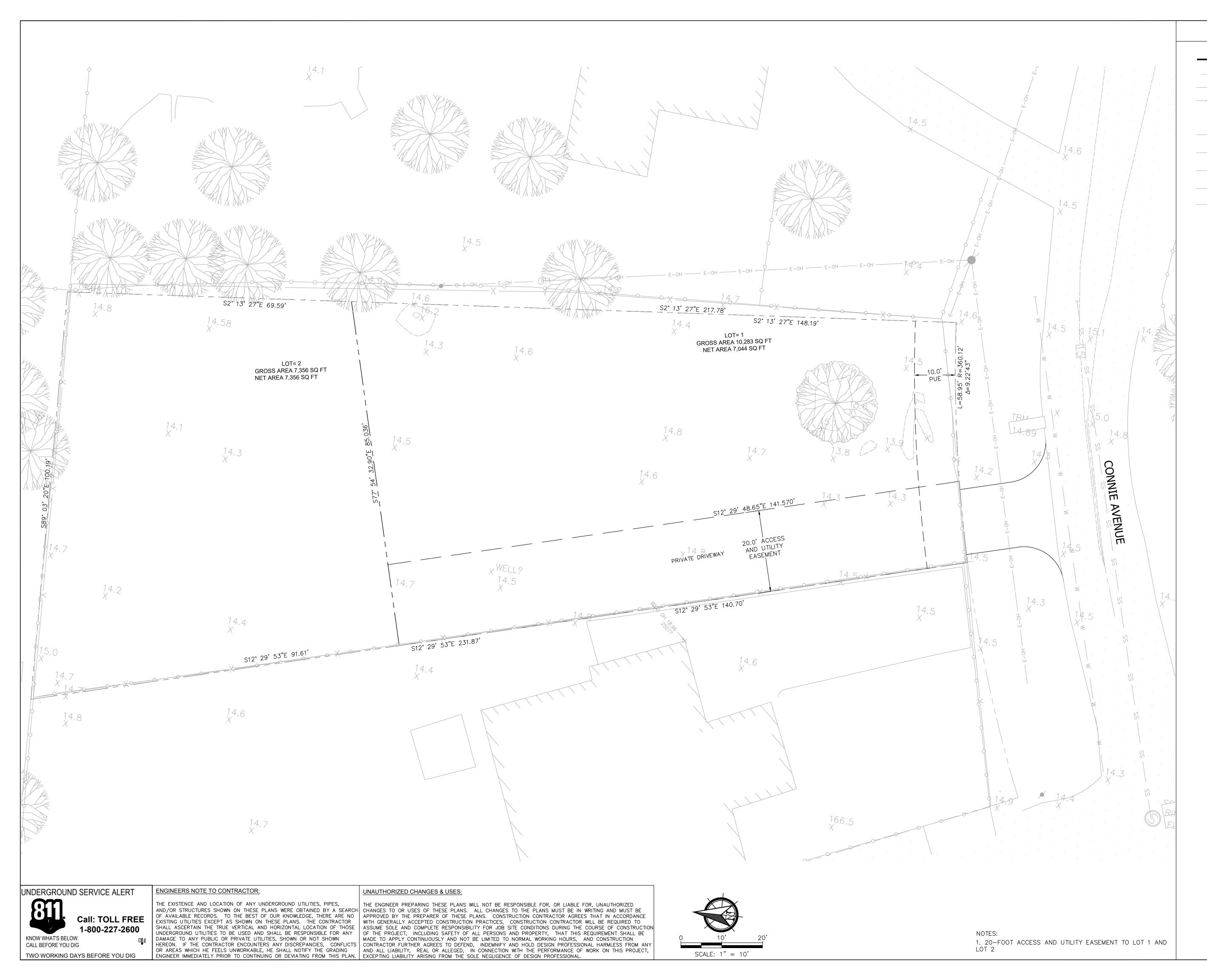
2. 10.00 FOOT WIDE EASEMENT FOR PUBLIC UTILITY PURPOSES PER PARCEL MAP COS 17-04 RECORDED IN BOOK 26, PAGE 95, SAN JOAQUIN COUNTY RECORDS.







## ATTACHMENT D



LEGEND  PROPERTY BOUNDARY  PROPERTY BOUNDARY  MAJOR CONTOUR  EX FENCE EX FENCE EX FENCE EX TREE W — EX WATER LINE							
15 MAJOR CONTOUR - X FENCE - EX FENCE EX TREE	000/1MG-20190801-WA0010 ind						
SS EX SANITARY SEWER   OH EX OVERHEAD LINE   SD EX STORM DRAIN   G EX GAS LINE	\\\100 - ENGINEERING PROJECTS\000_Stamp & Logo\IMG-20190801-WA0010.jpg						
TENTATIVE PARCEL MAP SITE PLAN			APN : 072-450-28				
DESCRIPTION		•					
- DATE	ı	•		1			
	1	3	4	<u>5</u>			

 SIGN DATE :
 01-03-2024

 DATE :
 01-03-2024

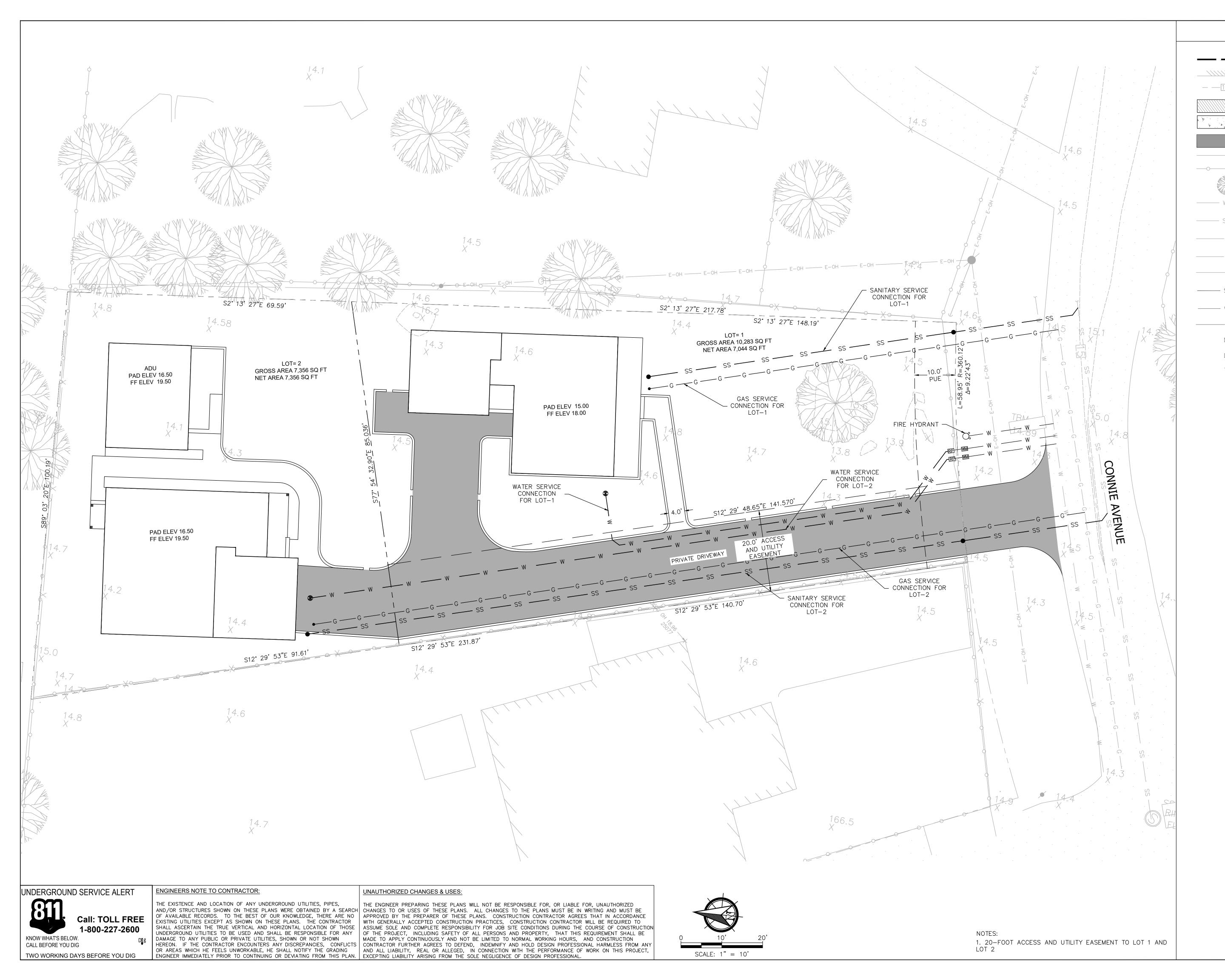
 SCALE :
 AS NOTED

 DRAWN BY:
 A.SINGH

 CHKD BY :
 M.SAINI

 PROJECT # :
 #####

C-1.0



ATTACH					MENT D						
PROPERTY BOUNDARY EX BUILDING MAJOR CONTOUR (N) BUILDING (N) CONCRETE ASPHALT											
EX FENCE EX FENCE EX TREE EX WATER LINE EX SANITARY SEWER EX OVERHEAD LINE EX STORM DRAIN EX GAS LINE											
<ul> <li>(N) SANITARY SEWER (SS)</li> <li>(N) WATER LINE</li> <li>(N) GAS LINE</li> <li>(N) WATER METER</li> <li>(N) BACKFLOW PREVENTION</li> <li>(N) FIRE HYDRANT</li> </ul>	TENTATIVE PARCEL MAP PROPOSED LOTS 9163 CONNIE AVENUE STOCKTON, CA 95209 APN : 072-450-28										
	DESCRIPTION										
	/ DATE	1	•	•	1						
	DA <sup>-</sup> SCA DR/ CHI	TE ALE AWN (D B)	: BY: Y :	01- AS A.S M.S	03-2 NOT INGH	024 ED <del>1</del>					
	PROPERTY BOUNDARY EX BUILDING MAJOR CONTOUR (N) BUILDING (N) CONCRETE ASPHALT EX FENCE EX FENCE EX FENCE EX TREE EX WATER LINE EX SANITARY SEWER EX OVERHEAD LINE EX STORM DRAIN EX GAS LINE (N) SANITARY SEWER (SS) (N) WATER LINE (N) WATER LINE (N) WATER LINE (N) WATER LINE (N) WATER METER (N) BACKFLOW PREVENTION	END PROPERTY BOUNDARY EX BUILDING MAJOR CONTOUR (N) BUILDING (N) CONCRETE ASPHALT EX FENCE EX TREE EX WATER LINE EX SANITARY SEWER EX OVERHEAD LINE EX STORM DRAIN EX GAS LINE (N) GAS LINE (N) GAS LINE (N) MATER METER (N) BACKFLOW PREVENTION (N) FIRE HYDRANT  NUMPER METER (N) ANTER METER (N) BACKFLOW PREVENTION (N) FIRE HYDRANT  NUMPER IND	END  PROPERTY BOUNDARY EX BUILDING MAJOR CONTOUR (N) BUILDING (N) CONCRETE ASPHALT EX FENCE EX TREE EX WATER LINE EX SANITARY SEWER EX OVERHEAD LINE EX STORM DRAIN EX GAS LINE (N) WATER LINE (N) GAS LINE (N) BACKFLOW PREVENTION (N) FIRE HYDRANT  SIGN DR  N) FIRE HYDRANT  SIGN DR  S	END PROPERTY BOUNDARY EX BUILDING MAJOR CONTOUR (N) BUILDING (N) CONCRETE ASPHALT EX FENCE EX TREE EX WATER LINE EX STORM DRAIN EX GAS LINE (N) SANITARY SEWER (SS) (N) WATER LINE (N) GAS LINE (N) BACKFLOW PREVENTION (N) FIRE HYDRANT (N) FIRE HY	FIND       Image: state of the	PROPERTY BOUNDARY EX BUILDING MAJOR CONTOUR (N) BUILDING (N) CONCRETE ASPHALT EX FENCE EX TREE EX WATER LINE EX SANITARY SEWER EX OVERHEAD LINE EX STORM DRAIN EX GAS LINE (N) SANITARY SEWER (SS) (N) WATER LETR (N) BACKFLOW PREVENTION (N) FIRE HYDRANT (N) FIRE HYDRANT (N) FIRE HYDRANT SIGN DATE: 01-03-2 SALE : AS NOT DRAWN BY: ASINGP CHKO BY : M.SAINGP					