OWNER'S STATEMENT

WE. THE UNDERSIGNED, HEREBY STATE THAT WE ARE ALL THE PARTIES HAVING RECORD TITLE INTEREST IN THE LANDS SUBDIVIDED AND SHOWN ON THIS FINAL MAP OF "TRACT NO. 3589, SUBDIVISIONS OF SAN JOAQUIN COUNTY, WESTLAKE VILLAGES, UNIT NO. 15 - VILLAGE I", CITY OF STOCKTON, CALIFORNIA, AND WE HEREBY CONSENT TO THE PREPARATION AND FILING OF THIS FINAL MAP IN THE OFFICE OF THE COUNTY RECORDER OF SAN JOAQUIN COUNTY, CALIFORNIA.

WE ALSO OFFER THE REAL PROPERTY DESCRIBED BELOW, DEDICATED AS AN EASEMENT FOR PUBLIC PURPOSES, ALL PUBLIC UTILITY EASEMENTS (PUE), SIDEWALK EASEMENTS (SE), SOUND WALL MAINTENANCE EASEMENTS (SME), THE WATER LINE EASEMENT, ALL STREET RIGHTS-OF-WAY, AND RELINQUISH TO THE CITY OF STOCKTON ALL ACCESS RIGHTS OF LOTS 1 AND 65 TO AND FROM HOLLOW REEF ROAD, ALL AS SHOWN ON THIS FINAL MAP.

OWNER: K L B BUY 1 LLC, A DELAWARE LIMITED LIABILITY COMPANY

MOTARY STATEMENT:

A NOTARY PUBLIC OR OTHER OFFICER COMPLETING THIS CERTIFICATE VERIFIES ONLY THE IDENTITY OF THE INDIVIDUAL WHO SIGNED THE DOCUMENT TO WHICH THIS CERTIFICATE IS ATTACHED, AND NOT THE TRUTHFULNESS, ACCURACY, OR VALIDITY OF THAT DOCUMENT.

STATE OF GALIFORNIA Arizona } S.S. COUNTY OF Maricopa

ON December 14, 2023, BEFORE ME, Natran Holf
A NOTARY PUBLIC, PERSONALLY APPEARED Tricia Patton

WHO PROVED TO ME ON THE BASIS OF SATISFACTORY EVIDENCE TO BE THE PERSON(S) WHOSE NAME(S) IS/ARE SUBSCRIBED TO THE WITHIN INSTRUMENT, AND ACKNOWLEDGED TO ME THAT HE/SHE/THEY EXECUTED THE SAME IN HIS/HER/THEIR AUTHORIZED CAPACITY(IES), AND THAT BY HIS/HER/THEIR SIGNATURE(S) ON THE INSTRUMENT THE PERSON(S). OR THE ENTITY UPON BEHALF OF WHICH THE PERSON(S) ACTED, EXECUTED THE INSTRUMENT.

Anzona CERTIFY UNDER PENALTY OF PERJURY UNDER THE LAWS OF THE STATE OF CALIFORNIA THAT THE FOREGOING

PARAGRAPH IS TRUE AND CORRECT.

SIGNATURE: 7 lathan Hol

PRINCIPAL COUNTY OF BUSINESS: Maricopa

Maricopa County Nathan Holt

Notary Public State of Arizona

COMMISSION NUMBER: 635526 MY COMMISSION EXPIRES: October 30, 2026

NOTARY STATEMENT:

A NOTARY PUBLIC OR OTHER OFFICER COMPLETING THIS CERTIFICATE VERIFIES ONLY THE IDENTITY OF THE INDIVIDUAL WHO SIGNED THE DOCUMENT TO WHICH THIS CERTIFICATE IS ATTACHED, AND NOT THE TRUTHFULNESS. ACCURACY, OR VALIDITY OF THAT DOCUMENT.

STATE OF CALIFORNIA COUNTY OF ____

______, 20_____, BEFORE ME, _____

A NOTARY PUBLIC, PERSONALLY APPEARED

WHO PROVED TO ME ON THE BASIS OF SATISFACTORY EVIDENCE TO BE THE PERSON(S) WHOSE NAME(S) IS/ARE SUBSCRIBED TO THE WITHIN INSTRUMENT, AND ACKNOWLEDGED TO ME THAT HE/SHE/THEY EXECUTED THE SAME IN HIS/HER/THEIR AUTHORIZED CAPACITY(IES), AND THAT BY HIS/HER/THEIR SIGNATURE(S) ON THE INSTRUMENT THE PERSON(S), OR THE ENTITY UPON BEHALF OF WHICH THE PERSON(S) ACTED, EXECUTED THE INSTRUMENT.

CERTIFY UNDER PENALTY OF PERJURY UNDER THE LAWS OF THE STATE OF CALIFORNIA THAT THE FOREGOING PARAGRAPH IS TRUE AND CORRECT.

WITNESS MY HAND

COMMISSION NUMBER:

PRINCIPAL COUNTY OF BUSINESS: _____ MY COMMISSION EXPIRES: ____

TRACT NO. 3589

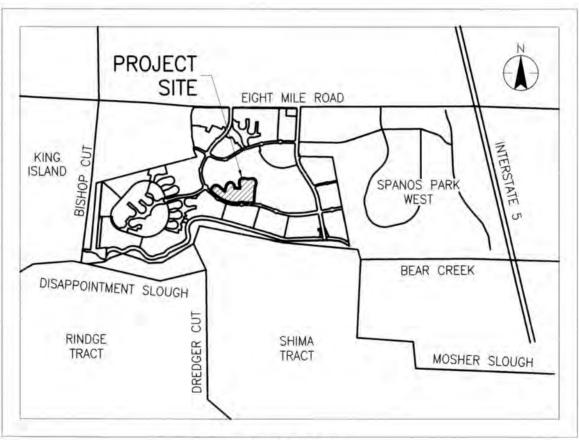
SUBDIVISIONS OF SAN JOAQUIN COUNTY

WESTLAKE VILLAGES, **UNIT NO. 15 - VILLAGE I**

BEING A SUBDIVISION OF LOT 4, AS SHOWN ON THE MAP OF WESTLAKE VILLAGES, UNIT 1A, FILED IN BOOK 43 OF MAPS AND PLATS, AT PAGE 195, SAN JOAQUIN COUNTY RECORDS, LYING IN SECTION 2, TOWNSHIP 2 NORTH, RANGE 5 EAST, MOUNT DIABLO BASE AND MERIDIAN CITY OF STOCKTON, SAN JOAQUIN COUNTY, CALIFORNIA DECEMBER, 2023



430 10th Street Modesto, CA 95354 Tel: 209.568.4477 Fax: 209.568.4478



VICINITY MAP NOT TO SCALE

CITY CLERK'S STATEMENT:

THIS IS TO STATE THAT AT ITS REGULARLY HELD MEETING ON THE THE CITY COUNCIL OF THE CITY OF STOCKTON, CALIFORNIA, PER COUNCIL RESOLUTION NO. APPROVED THIS FINAL MAP OF "TRACT NO. 3589, SUBDIVISIONS OF SAN JOAQUIN COUNTY, WESTLAKE VILLAGES, UNIT NO. 15 - VILLAGE I", CITY OF STOCKTON, CALIFORNIA, AND ACCEPTED ON BEHALF OF THE PUBLIC FOR PUBLIC USE, THE OFFER OF DEDICATION OF ALL PUBLIC UTILITY EASEMENTS (PUE), SIDEWALK EASEMENTS (SE), SOUND WALL MAINTENANCE EASEMENTS (SME), THE WATER LINE EASEMENT, AND THE RELINQUISHMENT TO THE CITY OF STOCKTON OF ALL ACCESS RIGHTS OF LOTS 1 AND 65 TO AND FROM HOLLOW REEF ROAD, ALL AS SHOWN ON THIS FINAL MAP, AND ACCEPTED THE OFFER OF DEDICATION ALL STREETS RIGHTS-OF-WAY, SUBJECT TO SATISFACTORY COMPLETION OF IMPROVEMENTS THEREON OF SAID STREET RIGHTS-OF-WAY IN ACCORDANCE WITH CHAPTER 16. ARTICLE 6 OF THE STOCKTON MUNICIPAL CODE, AND ANY AMENDMENTS THERETO, APPLICABLE AT THE TIME OF APPROVAL OF THE TENTATIVE

DATED THIS _____ DAY OF ______ , 20___ .

ELIZA R. GARZA, CMC CITY CLERK

THIS FINAL MAP IS SUBJECT TO THE PROVISIONS OF A SUBDIVISION AGREEMENT RECORDED ON , 20___ , AS DOCUMENT NO. _____ , SAN JOAQUIN COUNTY RECORDS

SURVEYOR'S STATEMENT

THIS MAP WAS PREPARED BY ME OR UNDER MY DIRECTION AND IS BASED UPON A FIELD SURVEY IN CONFORMANCE WITH THE REQUIREMENTS OF THE SUBDIVISION MAP ACT AND LOCAL ORDINANCE AT THE REQUEST OF STOCKTON WESTLAKE INVESTMENT, LLC, ON MAY 6, 2020. I HEREBY STATE THAT ALL THE MONUMENTS ARE OF THE CHARACTER AND OCCUPY THE POSITIONS INDICATED OR THAT THEY WILL BE SET IN THOSE POSITIONS BEFORE DECEMBER 31, 2023, AND THAT THE MONUMENTS ARE, OR WILL BE, SUFFICIENT TO ENABLE THE SURVEY TO BE RETRACED, AND THAT THIS FINAL MAP SUBSTANTIALLY CONFORMS TO THE CONDITIONALLY APPROVED TENTATIVE MAP.

DATED THIS 8 DAY OF DECEMBER

RYAN VANCE, L.S. 8225 LICENSE EXPIRATION DATE: 06/30/25



CITY ENGINEER'S STATEMENT:

I, ERIC ALVAREZ, HEREBY STATE THAT I AM THE CITY ENGINEER OF THE CITY OF STOCKTON, CALIFORNIA, AND THAT I HAVE EXAMINED THIS FINAL MAP OF "TRACT NO. 3589, SUBDIVISIONS OF SAN JOAQUIN COUNTY, WESTLAKE VILLAGES, UNIT NO. 15 - VILLAGE I", CITY OF STOCKTON, CALIFORNIA, AND THAT THE SUBDIVISION SHOWN HEREON IS SUBSTANTIALLY THE SAME AS IT APPEARED ON THE TENTATIVE MAP, AND ANY APPROVED ALTERATIONS THEREOF. FURTHER STATE THAT THIS FINAL MAP COMPLIES WITH ALL THE PROVISIONS OF CHAPTER 16, ARTICLE 6 OF THE STOCKTON MUNICIPAL CODE, AND ANY AMENDMENTS THERETO. APPLICABLE AT THE TIME OF APPROVAL OF THE TENTATIVE

REGISTRATION EXPIRATION DATE: 06/30/24



COUNTY SURVEYOR'S STATEMENT

I, JAMES E. HART, HEREBY STATE THAT I HAVE EXAMINED THIS FINAL MAP OF "TRACT NO. 3589, SUBDIVISIONS OF SAN JOAQUIN COUNTY, WESTLAKE VILLAGES, UNIT NO. 15 - VILLAGE I", CITY OF STOCKTON, CALIFORNIA AND THAT THE SUBDIVISION SHOWN HEREON COMPLIES WITH ALL THE PROVISIONS OF CHAPTER 2 OF THE CALIFORNIA SUBDIVISION MAP ACT, AS AMENDED, AND THAT THIS FINAL MAP IS TECHNICALLY CORRECT.

DATED THIS 26TH DAY OF DECEMBER

COUNTY SURVEYOR



RECORDER'S STATEMENT:

FILED THIS ______ DAY OF ______ , 20____ , AT _____ M.

IN BOOK _____ OF MAPS AND PLATS, AT PAGE _____,

AT THE REQUEST OF WH CONSULTING ENGINEERS.

STEVE J. BESTOLARIDES ASSESSOR-RECORDER-COUNTY CLERK

FEE \$ _____

ASSISTANT/DEPUTY RECORDER

BASIS OF BEARINGS:

BEARINGS, DISTANCES AND COORDINATES ARE BASED ON THE CALIFORNIA COORDINATE SYSTEM-83, ZONE 3, (1991.35). A LINE BETWEEN CITY OF STOCKTON MONUMENTS NO. 162 STAMPED "4N-17" AND NO. 1001 STAMPED "HARTE 1959-1974" BEARS N11°10'39"W AS CALCULATED FROM CITY OF STOCKTON HORIZONTAL CONTROL SURVEY PHASE XIV, FILED FOR RECORD IN BOOK 35 OF SURVEYS, AT PAGE 5, SAN JOAQUIN COUNTY RECORDS. ALL DISTANCES SHOWN ARE GROUND LEVEL DISTANCES AND MUST BE MULTIPLIED BY 0.99994186 TO OBTAIN GRID DISTANCES.

REFERENCES:

- WESTLAKE VILLAGES, UNIT 1A, BOOK 43 OF MAPS AND PLATS, AT PAGE 195, S.J.C.R.
- RECORD OF SURVEY, BOOK 35, PAGE 5, S.J.C.R.

2206115.63

2205935.67

2205937.22

2205939.94

2206259.06

17

2206257.46 | 6302416.20

13

15

17

6301936.87

6302135.00

6302316.67

6302393.04

6302394.26

SCALE: 1" = 100'

R=150.00' L=246.06'(M)(P1)

19

20

13

21

SHEET 3

22

23

10

WESTLAKE VILLAGES LINIT NO 1 LARGE LOT FINAL MAP BOOK 40

CONTROL FOR DESIGN AND CONSTRUCTION				LINE DATA	TABLE	LINE DATA TABLE						
1.0000000			LINE	BEARING	DISTANCE	LINE		BEARING			DISTANCE	
Point #	NORTHING	EASTING	L1	N50°53'34"E	41.13'(M)(R1)	L8		N82°54'48''W		38	.98'(M)(R1)	
1	2206249.45	6302672.29			The state of the s				-			
2	2206247.85	6302694.23	L2	N51°46'11''W	40.03'(M)(R1)	L9		N88°30'09''W		/4	.43'(M)(R1)	
3	2205933.39	6302649.23	L3	S86°52'47''W	64.00'(M)(R1)	L10	N89°14'32"E			78.41'(M)(R1)		
4	2205678.08	6302630.60	L4	S45°31'45"W	40.03'(M)(R1)	L11	S4°10'21''W			53.62'(M)(R1)		
5	2205681.54	6302329.37	L5	S83°42'03"E	32.00'(M)(R1)	L12		N15°18'19"W		106	5.21'(M)(R1)	
6	2205680.99	6302317.61	L6	N5°11'07''W	42.12'(M)(R1)	L13		N20°00'54"E		121	1.99'(M)(R1)	
7	2205679.81	6302126.65	L7	S7°05'12''W	28.07'(M)(R1)	L14	N3°07'	13"W N3°07'11	"W(R1)	65.62'(N) 65.01'(R1)(R3)	
8	2205750.45	6301790.38				TC DOW		0 No. 0 A 712 I				
9	2206001.80	6301427.83		CURVE DATA TABLE								
10	2206016.64	6301444.07	CI	JRVE	DELTA	RADIU	S	LENGTH	CH.BE	ARING	CHORD	
11	2205988.04	6301885.69		C1 0	0°07'16"	2335.0	00'	4.94	S85°17	7'47"W	4.94'(M)(R1)	

	LINE DATA TABLE								
ICE	LINE	BEARING	DISTANCE						
)(R1)	L8	N82°54'48''W	38.98'(M)(R1)						
)(R1)	L9	N88°30'09''W	74.43'(M)(R1)						
)(R1)	L10	N89°14'32"E	78.41'(M)(R1)						
V(P1)	144	C491010111W	53.62 (M)(P1)						

B=170°47'03" R=150.00' L=447.71(A)

31

LOT B

30

BUZZARDS BAY WAY

80

74

N87°57'05"W 201.52'(M)(R1)

WESTLAKE DRIVE

75

81

SEE SHEET 4

73

		CURVE	DATA TABLE		
CURVE	DELTA	RADIUS	LENGTH	CH.BEARING	CHORD
C1	0°07'16''	2335.00'	4.94'	S85°17'47''W	4.94'(M)(R1)
C2	1°22'31"	1113.00	26.72'	N85°55'24"E	26.72'(M)(R1)
C146	1°38'38" (1°38'40")(R1)	2295.00	65.85' (65.87')(R1)	S86°03'28"W	65.85'(M)(R3)

28

27

26

25

24

ALBATROSS DRIVE

9

8

NOTES:

ALL DISTANCES ARE MEASURED, UNLESS NOTED OTHERWISE.

 $\Delta = 33^{\circ} 13'29'' R = 375.00' L = 217.45'(M)(R1)$ Ch.Brng=S87°51'34"E Chord=214.42'(M)

40

N18°45'10"E(R)

41

42

44

45

86

68

87

67

64

SEE SHEET 6

63

 $\Delta = 8^{\circ}17'23''$ R=2335.00' L=337.84'(M)(R Ch.Brn9=N87°27'09''W Chord=337.54'(M)

S14°28'18"E(R)

46

88

O' Chord=264.96'(M)

39

38

36

35

70

C146

S4°38'35"E(R)

85

69

L10

34

83

71

33

82

72

N4°45'51"W(R)

S3°23'20"E(R)

- 2. EACH LOT SHALL BE DESIGNED, GRADED AND MAINTAINED TO PROVIDE PROPER DRAINAGE WITHOUT PONDING, CAUSING SOIL
- EROSION, OR DRAINAGE ONTO ADJACENT PROPERTY. ALL LOTS ARE TO DRAIN FROM REAR TO FRONT UNLESS OTHERWISE SHOWN. THIS MAP REFERS TO APPROVED TENTATIVE MAP TM 18-04 A&B.
- 4. ALL REFERENCES ARE TO SAN JOAQUIN COUNTY RECORDS AND BOOK OR VOLUME PRECEDES PAGE.
- 5. LOTS A (OPEN SPACE), B (OPEN SPACE), C (OPEN SPACE), AND D (OPEN SPACE), WILL BE OWNED AND MAINTAINED BY A MANDATORY HOMEOWNER'S ASSOCIATION.
- 6. BY THIS NOTE, ACCESS RIGHTS TO CORNER LOTS ARE RESTRICTED IN CONFORMANCE WITH STOCKTON MUNICIPAL CODE 16.36.030. FURTHER, THE DEVELOPER OF THE SUBDIVISION SHALL SELECT THE STREETS ABUTTING THE CORNER LOTS UPON WHICH ACCESS IS TO BE PROVIDED AND ACCESS IS HEREBY RESTRICTED ON ALL OTHER FRONTAGES.
- 7. A 3-FOOT WIDE SOUND WALL MAINTENANCE EASEMENT (SME) IS BEING DEDICATED ALONG STREETS SHOWN ON AND PER THIS MAP.
- 8. A 2-FOOT WIDE SIDEWALK EASEMENT (SE) IS BEING DEDICATED ALONG STREETS SHOWN ON AND PER THIS MAP. 9. FRONT OF LOT WITNESS CORNERS ARE SET 11 FROM THE ACTUAL POSITION, MEASURED ALONG THE LOT LINE
- EXTENSION. CURVE POINTS AND RETURN POINTS ARE MEASURED 1' RADIALLY FROM OR PERPENDICULAR TO THE RIGHT-OF-WAY, INTO THE STREET. SET CHISLED "+" IN CONCRETE, 1' DISTANCE FROM LOT CORNER ON LOT LINE PROJECTION. CURVE POINTS AND RETURN POINTS.

SUBDIVISION SUMMARY:

88 LOTS	=	16.40	ACRES
LOT A	=	0.08	ACRES
LOT B	=	0.08	ACRES
LOT C	=	0.08	ACRES
LOT D	=	0.08	ACRES
STREETS	=	4.03	ACRES
		-	

= 20.75 ACRES TOTAL UNIT

Ch.Brn9=N42°13'42

52

53

FOUND 3/4"

N=2206080.95 E=6302793.94

IRON PIPE PER (R1)

54

55

57

58

59

60

61

S6°41'32"W(R)

FD. BRASS DISC STAMPED

"HARTE 1959-1974" IN

DETAIL

NOT TO SCALE

FD. BRASS DISC STAMPED

N=2195390.92

E=6318131.97

"4N-17" IN MON. WELL (R2)

MON. WELL (R2)

N=2208772.00

E=6315487.93

TRACT NO. 3589

SUBDIVISIONS OF SAN JOAQUIN COUNTY

WESTLAKE VILLAGES, **UNIT NO. 15 - VILLAGE I**

BEING A SUBDIVISION OF LOT 4, AS SHOWN ON THE MAP OF WESTLAKE VILLAGES, UNIT 1A, FILED IN BOOK 43 OF MAPS AND PLATS, AT PAGE 195, SAN JOAQUIN COUNTY RECORDS, LYING IN SECTION 2, TOWNSHIP 2 NORTH, RANGE 5 EAST, MOUNT DIABLO BASE AND MERIDIAN CITY OF STOCKTON, SAN JOAQUIN COUNTY, CALIFORNIA MARCH, 2023

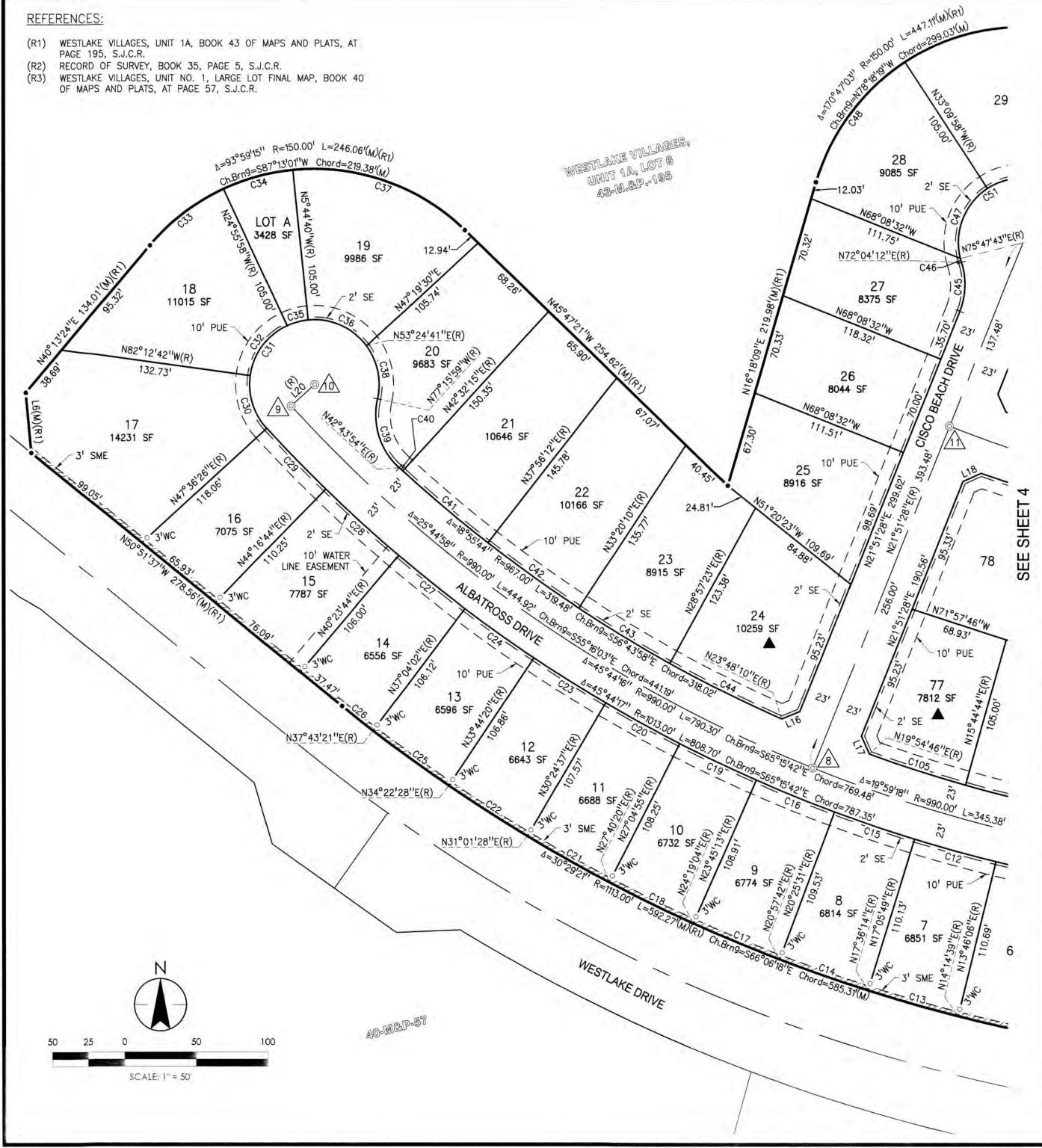


430 10th Street Modesto, CA 95354 Tel: 209.568.4477 Fax: 209.568.4478

LEGEND:

- FOUND 3/4" IRON PIPE TAGGED L.S. 8225 PER (R1)
- FOUND 3/4" IRON PIPE TAGGED L.S. 5922 IN MONUMENT WELL PER (R3), CERTIFICATE OF CORRECTION, D.N. 2007-106289, S.J.C.R.
 - FOUND CITY OF STOCKTON CONTROL MONUMENT, 2-1/2" BRASS DISC IN MON. WELL PER (R2), STAMPED AS NOTED
- SET 3/4" x 30" LONG IRON PIPE TAGGED L.S. 8225
- SET 1/2" X 24" LONG IRON PIPE TAGGED L.S. 8225 AT ALL REAR LOT CORNERS, UNLESS OTHERWISE NOTED.
- SET 3/4" X 30" LONG IRON PIPE TAGGED L.S. 8225 IN MONUMENT WELL
- WITNESS CORNER: SET 1/2" X 24" LONG IRON PIPE TAGGED L.S. 8225 AT OFFSET NOTED. ALL LOT DIMENSIONS SHOWN ALONG LOT LINES THAT CONTAIN A WITNESS CORNER ARE FROM THE LOT CORNER TO LOT CORNER.
- SAN JOAQUIN COUNTY RECORDS S.J.C.R.
- MAPS AND PLATS
- MEASURED DISTANCE
- PUBLIC UTILITY EASEMENT
- RADIAL BEARING SIDEWALK EASEMENT
- SOUND WALL MAINTENANCE EASEMENT
- 3'WC 3' WITNESS CORNER
- CURVE TABLE REFERENCE
- LINE TABLE REFERENCE L99
- LITTITUTE EXISTING RESTRICTED ACCESS PER (R1)
- *********** RESTRICTED ACCESS PER THIS MAP
- CENTERLINE GRID COORDINATE NUMBERS
- SEE NOTE 6, THIS SHEET

SHEET 2 OF 6



LINE DATA TABLE BEARING DISTANCE LINE L6 N5°11'07"W 42.12 L16 N67°45'11"E 13.68 L17 N24°02'15"W 13.68 L18 N65°43'57"E 13.97' L20 N47°36'26"E 22.001

CURVE	DELTA	RADIUS	LENGTH	CH.BEARING	CHORD
C12	3°19'43"	1013.00	58.85'	S74°34'03"E	58.84
C13	3°21'35"	1113.00'	65.26	N74°04'34''W	65.25
C14	3°21'28''	1113.00'	65.23	N70°43'02"W	65.22
C15	3°19'42"	1013.00	58.85'	S71°14'20"E	58.84
C16	3°19'42"	1013.00'	58.85'	S67°54'38"E	58.84
C17	3°21'22"	1113.00'	65.19'	N67°21'37"W	65.19
C18	3°21'16"	1113.00'	65.16	N64°00'18''W	65.15
C19	3°19'42"	1013.00'	58.85'	S64°34'56"E	58.84
C20	3°19'42"	1013.00'	58.85'	S61°15'14"E	58.84
C21	3°21'08''	1113.00'	65.12'	N60°39'06''W	65.11'
C22	3°21'00''	1113.00'	65.08'	N57°18'02"W	65.07
C23	3°19'43''	1013.00'	58.85'	S57°55'31"E	58.84
C24	3°19'42''	1013.00'	58.85'	S54°35'49"E	58.84
C25	3°20'53"	1113.00'	65.04	N53°57'05"W	65.03
C26	1°25'02"	1113.00'	27.53'	N51°34'08''W	27.53
C27	3°19'42''	1013.00'	58.85'	S51°16'07"E	58.84
C28	3°53'00''	1013.00'	68.66'	S47°39'46"E	68.64
C29	3°19'42''	1013.00'	58.85'	S44°03'25"E	58.84
C30	50°10'52"	45.00'	39.41'	S17°18'08"E	38.16
C31	235°07'34"	45.00'	184.67'	S75°10'14"W	79.79
C32	57°16'44"	45.00'	44.99'	S36°25'40''W	43.14
C33	24°50'38"	150.00'	65.05	N52° 38' 43"E	64.53
C34	19°11'17''	150.00'	50.23'	S74°39'41"W	50.00'
C35	19°11'18''	45.00'	15.07	S74°39'41"W	15.00
C36	59°09'21"	45.00'	46.46'	N66°09'59''W	44.42
C37	49°57'19''	150.00'	130.78	S70°46'01"E	126.68
C38	49°19'20"	45.00'	38.74	N11°55'39''W	37.55
C39	60°00'07''	50.00'	52.36'	N17°16'03"W	50.00
C40	0°11'39"	967.00'	3.28	N47°21'56"W	3.28'
C41	4°36'03"	967.00'	77.65'	N49°45'46"W	77.63
C42	4°36'02"	967.00'	77.65'	N54°21'49''W	77.63
C43	4°22'47''	967.00'	73.92'	N58°51'13"W	73.90
C44	5°09'13"	967.00'	86.98'	N63°37'13"W	86.95
C45	39°47'16''	50.00'	34.72'	S1°57'50"W	34.03
C46	3°43'31"	45.00'	2.93'	S16°04'02"E	2.93'
C47	71°02'19"	45.00'	55.79'	S21°18'53"W	52.29
C48	40°31'53"	150.00'	106.11'	N36°34'06"E	103.91
C51	259°34'31"	45.00'	203.87'	N68°08'32"W	69.16
C105	4°10'02"	967.00'	70.331	N72°10'15"W	70.31

TRACT NO. 3589
SUBDIVISIONS OF SAN JOAQUIN COUNTY

WESTLAKE VILLAGES, UNIT NO. 15 - VILLAGE I

BEING A SUBDIVISION OF LOT 4, AS SHOWN ON THE MAP OF WESTLAKE VILLAGES, UNIT 1A, FILED IN BOOK 43 OF MAPS AND PLATS, AT PAGE 195, SAN JOAQUIN COUNTY RECORDS, LYING IN SECTION 2, TOWNSHIP 2 NORTH, RANGE 5 EAST, MOUNT DIABLO BASE AND MERIDIAN CITY OF STOCKTON, SAN JOAQUIN COUNTY, CALIFORNIA MARCH, 2023



430 10th Street Modesto, CA 95354 Tel: 209.568.4477 Fax: 209.568.4478

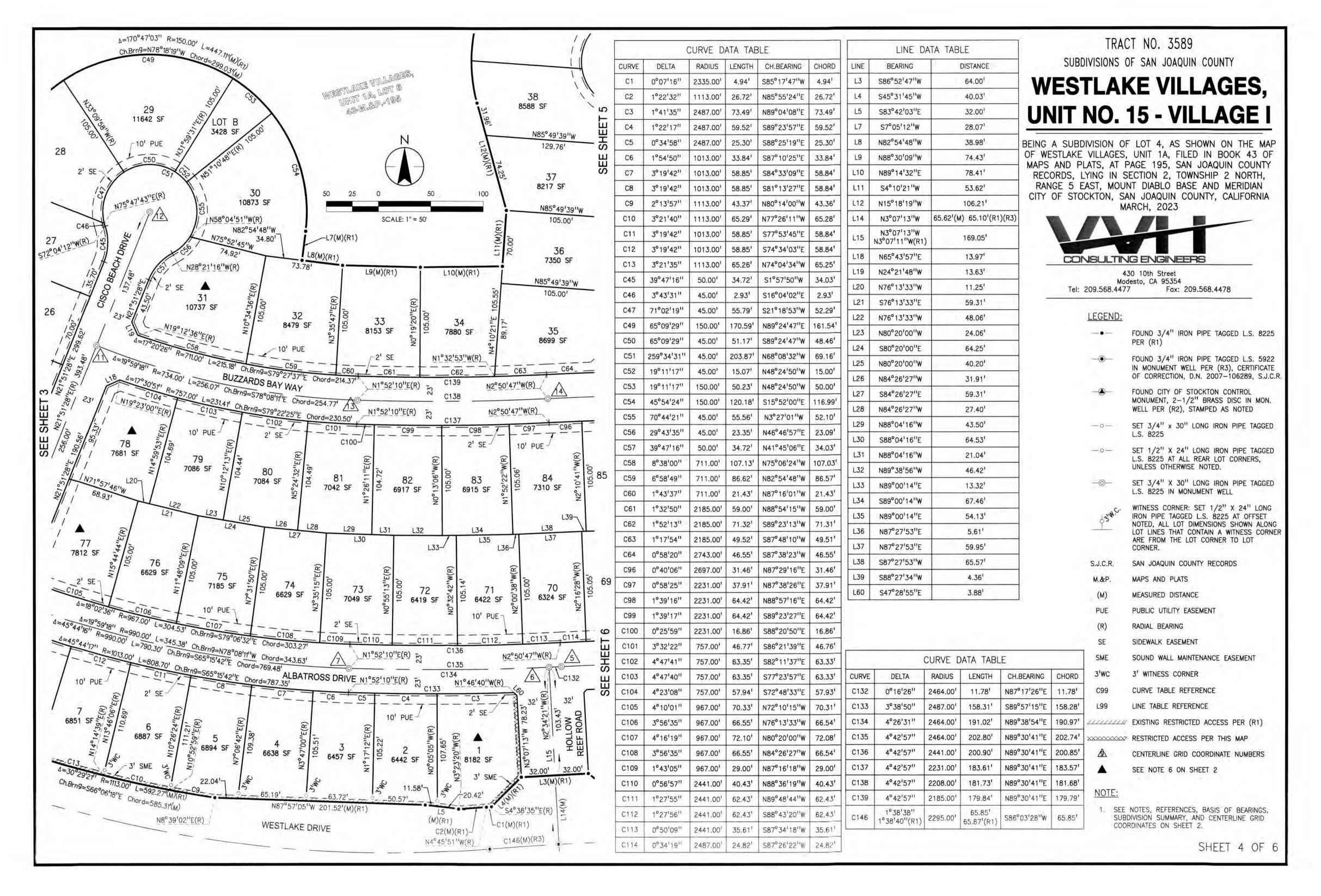
LEGEND:

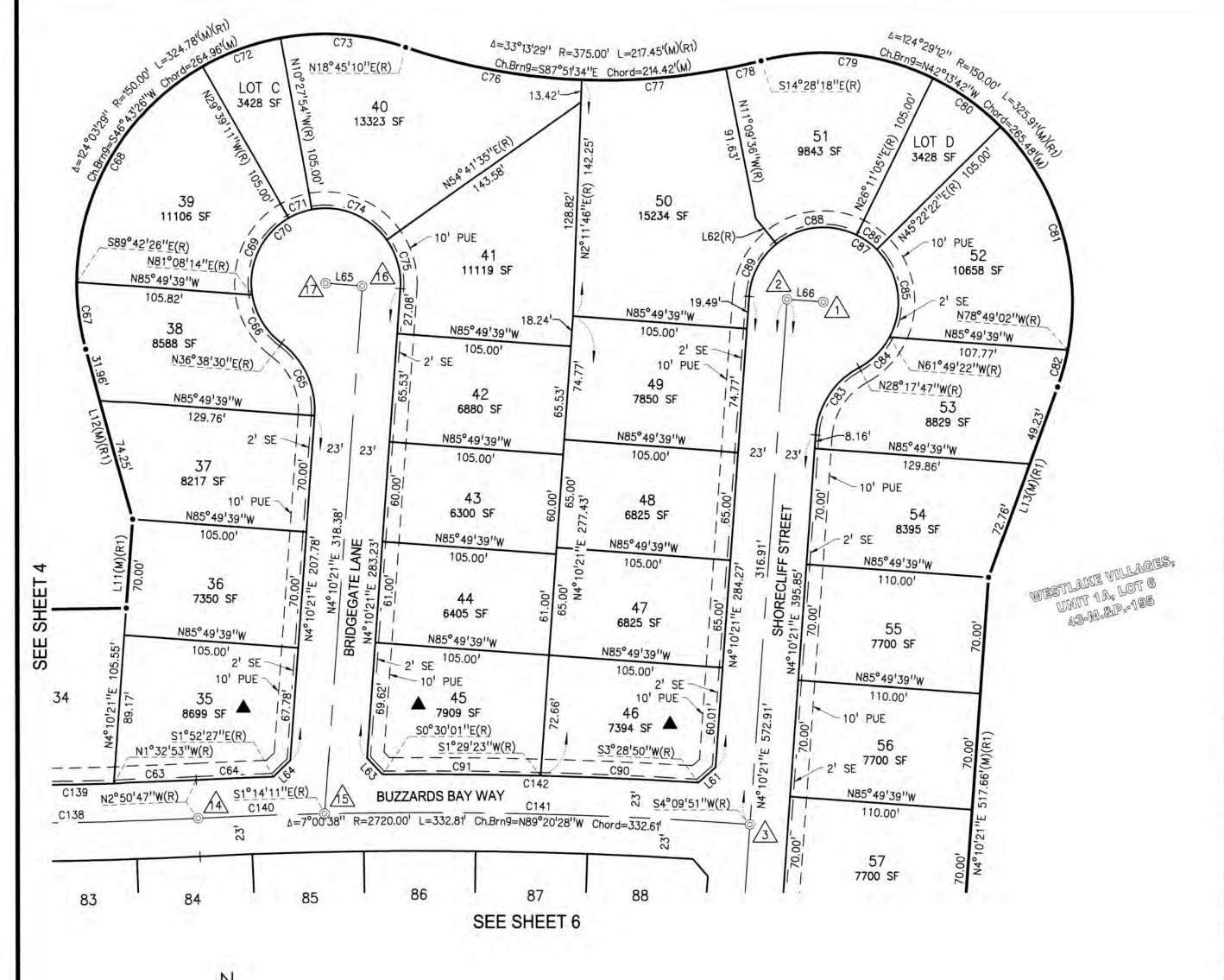
- FOUND 3/4" IRON PIPE TAGGED L.S. 8225 PER (R1)
- FOUND 3/4" IRON PIPE TAGGED L.S. 5922
 IN MONUMENT WELL PER (R3), CERTIFICATE
 OF CORRECTION, D.N. 2007–106289, S.J.C.R.
- FOUND CITY OF STOCKTON CONTROL MONUMENT, 2-1/2" BRASS DISC IN MON. WELL PER (R2), STAMPED AS NOTED
- -o- SET 3/4" x 30" LONG IRON PIPE TAGGED L.S. 8225
 - SET 1/2" X 24" LONG IRON PIPE TAGGED
 L.S. 8225 AT ALL REAR LOT CORNERS,
 UNLESS OTHERWISE NOTED.
- SET 3/4" X 30" LONG IRON PIPE TAGGED L.S. 8225 IN MONUMENT WELL
- WITNESS CORNER: SET 1/2" X 24" LONG IRON PIPE TAGGED L.S. 8225 AT OFFSET NOTED, ALL LOT DIMENSIONS SHOWN ALONG LOT LINES THAT CONTAIN A WITNESS CORNER ARE FROM THE LOT CORNER TO LOT
- S.J.C.R. SAN JOAQUIN COUNTY RECORDS
- M.&P. MAPS AND PLATS
- (M) MEASURED DISTANCE
- PUE PUBLIC UTILITY EASEMENT
- (R) RADIAL BEARING
- SE SIDEWALK EASEMENT
- SME SOUND WALL MAINTENANCE EASEMENT
- 3'WC 3' WITNESS CORNER
- 99 CURVE TABLE REFERENCE
- .99 LINE TABLE REFERENCE
- LILLILLI EXISTING RESTRICTED ACCESS PER (R1)
- - CENTERLINE GRID COORDINATE NUMBERS
 - SEE NOTE 6 ON SHEET 2

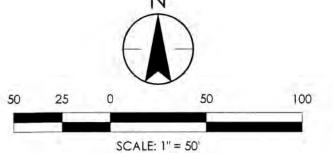
NOTE:

 SEE NOTES, BASIS OF BEARINGS, SUBDIVISION SUMMARY, AND CENTERLINE GRID COORDINATES ON SHEET 2.

SHEET 3 OF 6







REFERENCES:

- (R1) WESTLAKE VILLAGES, UNIT 1A, BOOK 43 OF MAPS AND PLATS, AT PAGE 195, S.J.C.R.
- (R2) RECORD OF SURVEY, BOOK 35, PAGE 5, S.J.C.R.
- (R3) WESTLAKE VILLAGES, UNIT NO. 1, LARGE LOT FINAL MAP, BOOK 40 OF MAPS AND PLATS, AT PAGE 57, S.J.C.R.

LINE	BEARING	DISTANCE
L11	S4°10'21''W	53.62'
L12	N15°18'19"W	106.21
L13	N20°00'54"E	121.99'
L61	S48°51'21"W	13.84
L62	S38°58'24"E	20.00'
L63	N43°11'19"W	13.51'
L64	S46°11'01"W	14.26
L65	S85°49'39"E	22.001
L66	N85°49'39"W	22.001

LINE DATA TARLE

TRACT NO. 3589
SUBDIVISIONS OF SAN JOAQUIN COUNTY

WESTLAKE VILLAGES, UNIT NO. 15 - VILLAGE I

BEING A SUBDIVISION OF LOT 4, AS SHOWN ON THE MAP OF WESTLAKE VILLAGES, UNIT 1A, FILED IN BOOK 43 OF MAPS AND PLATS, AT PAGE 195, SAN JOAQUIN COUNTY RECORDS, LYING IN SECTION 2, TOWNSHIP 2 NORTH, RANGE 5 EAST, MOUNT DIABLO BASE AND MERIDIAN CITY OF STOCKTON, SAN JOAQUIN COUNTY, CALIFORNIA MARCH, 2023



430 10th Street Modesto, CA 95354 Tel: 209.568.4477 Fax: 209.568.4478

LEGEND:

CURVE DATA TABLE

49.52

40.84

54.36

15.07

50.23

76.49

51.17'

31.01

108.361

87.41'

21.68'

50.23'

50.21

26.33

57.18'

15.07

51.17

95.31

95.26'

2720.00' 76.43' S87°57'31"W

3°58'51" | 2743.00' | 190.57' | N88°30'36"W | 190.54'

LENGTH CH.BEARING

46.55' S87°38'23"W

50.21' S24°35'35"E

34.95' S31°06'38"E

157.22' N30°19'11"E

186.56' S65°24'25''W

S87°48'10"W

N7°30'23"W

S25°44'32"W

S69°56'28"W

S69°56'28"W

S85°51'22"E

N67°53'09"W

N15°34'02"W

S79°31'32"E

N77°11'03"E

N54°13'17"W

N32°56'17"E

N44°56'26"E

N8° 13'30"W

N54° 13' 17"W

S83°36'20"W

36.80' | S27°35'59''W | 35.78'

N87°30'54"W

N89°30'19"W

181.73' N89°30'41"E 181.68'

2185.00' | 179.84' | N89°30'41"E | 179.79'

2720.00' 256.38' N88°32'10''W 256.29'

106.45' S84°08'37"E

146.11' S16°43'20"E

23.12' S15°35'56"W

186.55' N57°03'43"W

N85°31'05"E

CHORD

49.51

46.55

48.12

34.08

150.121

51.11

78.89

15.00

50.00

75.67

48.46

30.40

107.991

87.22

21.67

104.22

50.00

140.40

25.96

53.41

15.00

78.89

48.46

95.31

95.26

76.43

RADIUS

2185.00

2743.00

50.00

45.00

150.00

150.00

45.00

45.00

45.00

150.00

150.00

45.00

45.00

375.00

375.00

375.001

150.00'

150.00'

150.00'

150.00

50.00

45.00

45.00

45.00

45.00

45.00

45.00

2743.00

2743.00

2208.001

CURVE

C63

C64

C65

C66

C67

C68

C69

C70

C72

C73

C74

C75

C76

C77

C78

C79

C80

C81

C82

C83

C84

C85

C86

C87

C88

C89

C90

C91

C138

C139

C140

C141

C142

DELTA

0°58'20"

57°31'52"

44°29'44"

15°35'53"

60°03'15"

69° 12' 35"

237°31'52"

19°11'17"

19°11'17"

29°13'04"

65°09'29"

39°28'46"

16°33'24"

13°21'22"

3°18'42"

40°39'23"

19°11'17"

55°48'36"

8°49'56"

57°31'52"

33°31'35"

72°48'16"

19°11'17"

237°31'52"

65°09'29"

46°51'15"

1°59'27"

1°59'24"

4° 42'57"

4°42'57"

1°36'36"

5°24'02"

- FOUND 3/4" IRON PIPE TAGGED L.S. 8225 PER (R1)
- FOUND 3/4" IRON PIPE TAGGED L.S. 5922
 IN MONUMENT WELL PER (R3), CERTIFICATE
 OF CORRECTION, D.N. 2007–106289, S.J.C.R.
- FOUND CITY OF STOCKTON CONTROL MONUMENT, 2-1/2" BRASS DISC IN MON. WELL PER (R2), STAMPED AS NOTED
- ○— SET 3/4" x 30" LONG IRON PIPE TAGGED L.S. 8225
- SET 1/2" X 24" LONG IRON PIPE TAGGED
 L.S. 8225 AT ALL REAR LOT CORNERS,
 UNLESS OTHERWISE NOTED.
- —⊚— SET 3/4" X 30" LONG IRON PIPE TAGGED L.S. 8225 IN MONUMENT WELL

WITNESS CORNER: SET 1/2" X 24" LONG
IRON PIPE TAGGED L.S. 8225 AT OFFSET
NOTED, ALL LOT DIMENSIONS SHOWN ALONG
LOT LINES THAT CONTAIN A WITNESS CORNER
ARE FROM THE LOT CORNER TO LOT

S.J.C.R. SAN JOAQUIN COUNTY RECORDS

M.&P. MAPS AND PLATS

(M) MEASURED DISTANCE

PUE PUBLIC UTILITY EASEMENT

(R) RADIAL BEARING

SIDEWALK EASEMENT

SME SOUND WALL MAINTENANCE EASEMENT

3'WC 3' WITNESS CORNER

CORVE TABLE REFERENCE

CONVE TABLE REFEREN

L99 LINE TABLE REFERENCE

L111111111 EXISTING RESTRICTED ACCESS PER (R1)

CENTERLINE GRID COORDINATE NUMBERS

▲ SEE NOTE 6 ON SHEET 2

NO

 SEE NOTES, BASIS OF BEARINGS, SUBDIVISION SUMMARY, AND CENTERLINE GRID COORDINATES ON SHEET 2.

L3 S86°52'47''W L4 S45°31'45''W	64.00'	L39	S88°27'34''W	4.36'		N87°06'52''W	3.53'	L5/	S78°00'46"E	30.67'	
	40.03'	L40	N88°27'34"E	62.03'	L49	N87°06'52''W	69.64'	L58	S78°00'46"E	19.33'	
14 N3°07'13"W N3°07'11"W(R1)	65.62'(M) 65.01'(R1)(R3)	L41		57.67'	L50	S87°06'52"E	73.17'	L59	N42° 15'23"E	3.91'	
		L42			L51			1			
// A 4	169.06'	-		7.08'		S41°09'04"E	13.75	L60	S47°28'55"E	3.88'	N
34 S89°00'14''W	67.46'	L43		65.85'	L52	S48°49'24"W	13.85				
.35 N89°00'14"E	54.13'	L44	S89°45'41"W	58.77'	L53	N5°02'48''W	50.00'				$(- \Delta -)$
.36 N87°27'53''E	5.61'	L45	N88°41'07''W	5.98'	L54	N5°02'48''W	26.12				
C138 747 W(NZ) 74 C	Δ=7°00′38" R=2720.00 6°18′51" R=2697.00' L=297.20' C95 C95 C95 C95 C95 C95 C95 C9	86 943 SF 1 SE 1 145 1 L=301.	45 BAY WAY 2.81 Ch.Brng=N8 ng=N89°41'22"W 10' 1	Chord=297 7 SF SF SF SPINE (A) 121 C122 63 6393 SF C129 2335.00' L	Chord=3 (24'33') C118 Chord=3 (25'00') Chord=3 (25'00') C18 (25'00') C	2' SE 04"W(R) 88 73 SF 66 49 50 1,92.6' 4 1,92.66 8,173 SF 6,173 SF 6	SHORECLIFF STREET	G C125 + 551 + 451 - 33.51' - 74.18'	8157 SF N85° 49'39"W 104.55' 2' SE 60 8598 SF N59° 35'19"W(R) 117.92" W(R)	74.18' 70.00' 74.18' 70.00' N4°10'21''F 517 55''''	1

LINE DATA TABLE

DISTANCE

59.95

65.57

4.36

LINE

BEARING

N87°27'53"E

S87°27'53"W

L39 | S88°27'34''W |

LINE

L37

L38

LINE DATA TABLE

DISTANCE

67.21

61.23

LINE

BEARING

N88°41'07"W

L48 N87°06'52"W 3.53

L46 | S88°41'07"E

LINE DATA TABLE

DISTANCE

23.88

50.00

30.67

BEARING

L55 N5°02'48"W

L56 | N78°00'46"W

L57 | S78°00'46"E

LINE DATA TABLE

DISTANCE

41.13

40.03

64.00

BEARING

N50°53'34"E

N51°46'11"W

S86°52'47"W

LINE

L1

L2

L3

REFERENCES:

CURVE

C1

C2

C3

C92

C93

C94

C95

C96

C97

C98

C112

C113

C114

C115

C116

C117

C118

C119

C120

C121

C122

C123

C124

C125

C126

C127

C128

C129

C130

C137

C140

C145

C146

DELTA

0°07'16"

1°22'32"

1°41'35"

1°21'07"

1°25'52"

1°25'53"

1°25'53"

0°40'06"

0°58'25"

1°39'16"

1°27'55"

0°50'09"

0°34'19"

1°22'17"

1°27'20"

1°29'08"

1°22'16"

2°06'28"

1°27'44"

0°36'37"

10°06'39"

25°04'36"

46°29'57"

35°27'29"

9°13'09"

1°56'05"

2°01'45"

1°27'44"

C132 | 0°16'26" | 2464.00' |

C133 3°38'50" 2487.00'

C135 | 4°42'57" | 2464.00'

C136 | 4°42'57" | 2441.00' |

C138 | 4°42'57" | 2208.00' |

C141 5°24'02" 2720.00

C143 | 107°02'02" | 56.00'

1°38'38"

C144 4°10'49" 2441.00'

- WESTLAKE VILLAGES, UNIT 1A, BOOK 43 OF MAPS AND PLATS, AT
- PAGE 195, S.J.C.R. RECORD OF SURVEY, BOOK 35, PAGE 5, S.J.C.R.
- WESTLAKE VILLAGES, UNIT NO. 1, LARGE LOT FINAL MAP, BOOK 40 OF MAPS AND PLATS, AT PAGE 57, S.J.C.R.

RADIUS

2335.00

1113.00

2487.00

2697.00

2697.00

2697.00

2697.00

2697.00

2231.00

2231.00

2441.00

2441.00

2487.00

2487.00

2487.00

2487.00

2487.00

2441.00

2441.00

2441.00

98.00

56.00

56.00

56.00

98.00

2335.00

2335.00

2335.00

1°27'44" | 2335.00'

C131 1°24'05" 2335.00' 57.11'

C134 | 4°26'31" | 2464.00' | 191.02'

4°42'57" | 2231.00'

1°36'36" 2720.00

6°15'20" | 2487.00'

1°38'40''(R1)| 2295.00'

CURVE DATA TABLE

LENGTH

4.94

26.72

73.49

63.63

67.37

67.37

67.37

31.46

37.91

64.42

62.43

35.61

24.82

59.52

63.18

64.48

59.52

89.79

62.30

26.00

17.29

24.51

45.45

34.66

15.77

78.85

82.70

59.59

59.59

11.78'

158.31

202.80

200.91

183.62

181.73

76.43

256.381

106211

178.09

2752'4'

65.85'(M)

65.87'(R1)

CH.BEARING CHORD

S85°17'47''W | 4.94'

N85°55'24"E 26.72

N89°04'08"E 73.49"

S87°12'29"E 63.63"

S88°35'59"E 67.37

N89°58'08"E 67.37'

N88°32'15"E 67.37'

N87°29'16"E 31.46'

N87°38'26"E 37.91

N88°57'16"E 64.42'

S87°34'18"W | 35.61'

62.43

24.82

59.52

63.18

64.48

59.52

89.79

62.30

26.00

17.27

24.31

44.21

34.11

15.75

78.85

82.69

59.591

59.59

76.43

S88°43'20"W

S87°26'22"W

S88°24'40"W

S89°49'29"W

N88°42'17"W

N87°16'35"W

N88°45'00"E

S89°27'54"E

S88°25'43"E

S83°04'05"E

N89°26'56"E

N53°39'40"E

N12°40'57"E

N0°26'13"W

N84°16'30"W

N86°15'25"W

N88°00'10"W

N89°27'54"W

N87°17'26"E

S89°06'11''W 57.11'

S89°57'15"E | 158.28

N89°38'54"E | 190.97'

N89°30'41"E | 202.74'

N89°30'41"E | 200.85'

N89°30'41"E 183.57

N89°30'41"E | 181.68

N88°32'10"W | 256.29

N48°28'13"E 90.05'

S89°47'11"W | 178.05'

N89°43'07"W 271.40'

S86°03'28"W 65.85"

S87°57'31"W

TRACT NO. 3589 SUBDIVISIONS OF SAN JOAQUIN COUNTY

WESTLAKE VILLAGES, **UNIT NO. 15 - VILLAGE I**

BEING A SUBDIVISION OF LOT 4, AS SHOWN ON THE MAP OF WESTLAKE VILLAGES, UNIT 1A, FILED IN BOOK 43 OF MAPS AND PLATS, AT PAGE 195, SAN JOAQUIN COUNTY RECORDS, LYING IN SECTION 2, TOWNSHIP 2 NORTH. RANGE 5 EAST, MOUNT DIABLO BASE AND MERIDIAN CITY OF STOCKTON, SAN JOAQUIN COUNTY, CALIFORNIA MARCH, 2023



430 10th Street Modesto, CA 95354 Fax: 209.568.4478 Tel: 209.568.4477

LEGEND:

- FOUND 3/4" IRON PIPE TAGGED L.S. 8225 PER (R1)
- FOUND 3/4" IRON PIPE TAGGED L.S. 5922 IN MONUMENT WELL PER (R3), CERTIFICATE OF CORRECTION, D.N. 2007-106289, S.J.C.R.
- FOUND CITY OF STOCKTON CONTROL MONUMENT, 2-1/2" BRASS DISC IN MON. WELL PER (R2), STAMPED AS NOTED
- SET 3/4" x 30" LONG IRON PIPE TAGGED -0-L.S. 8225
- SET 1/2" X 24" LONG IRON PIPE TAGGED L.S. 8225 AT ALL REAR LOT CORNERS, UNLESS OTHERWISE NOTED.
- SET 3/4" X 30" LONG IRON PIPE TAGGED L.S. 8225 IN MONUMENT WELL

WITNESS CORNER: SET 1/2" X 24" LONG IRON PIPE TAGGED L.S. 8225 AT OFFSET NOTED, ALL LOT DIMENSIONS SHOWN ALONG LOT LINES THAT CONTAIN A WITNESS CORNER ARE FROM THE LOT CORNER TO LOT CORNER.

S.J.C.R. SAN JOAQUIN COUNTY RECORDS

MAPS AND PLATS

MEASURED DISTANCE

PUBLIC UTILITY EASEMENT

(R) RADIAL BEARING

SIDEWALK EASEMENT

SOUND WALL MAINTENANCE EASEMENT

3' WITNESS CORNER

CURVE TABLE REFERENCE

LINE TABLE REFERENCE L99

LILILIA EXISTING RESTRICTED ACCESS PER (R1)

CENTERLINE GRID COORDINATE NUMBERS

SEE NOTE 6 ON SHEET 2

NOTE:

1. SEE NOTES, BASIS OF BEARINGS, SUBDIVISION SUMMARY, AND CENTERLINE GRID COORDINATES ON SHEET 2.

SHEET 6 OF 6