

General Plan Map

June 13, 2024



Property Information

Property ID 13508001-45848
Location 1748 W FREMONT ST
Owner KARABALA, BASEL & MAJED



MAP FOR REFERENCE ONLY
NOT A LEGAL DOCUMENT














City of Stockton, CA makes no claims and no warranties, expressed or implied, concerning the validity or accuracy of the GIS data presented on this map.

Geometry updated 05/03/2023
 Data updated 05/01/2023

Print map scale is approximate.
 Critical layout or measurement
 activities should not be done using
 this resource.

Map Theme Legends

General Plan Map

-  ECONOMIC AND EDUCATION ENTERPRISE
-  RESIDENTIAL ESTATE
-  LOW DENSITY RESIDENTIAL
-  MEDIUM DENSITY RESIDENTIAL
-  HIGH DENSITY RESIDENTIAL
-  ADMINISTRATIVE-PROFESSIONAL
-  COMMERCIAL
-  INDUSTRIAL
-  INSTITUTIONAL
-  OPEN SPACE/ AGRICULTURE
-  PARKS AND RECREATION
-  MIXED USE
-  RIGHT OF WAY

City of Stockton GIS data