

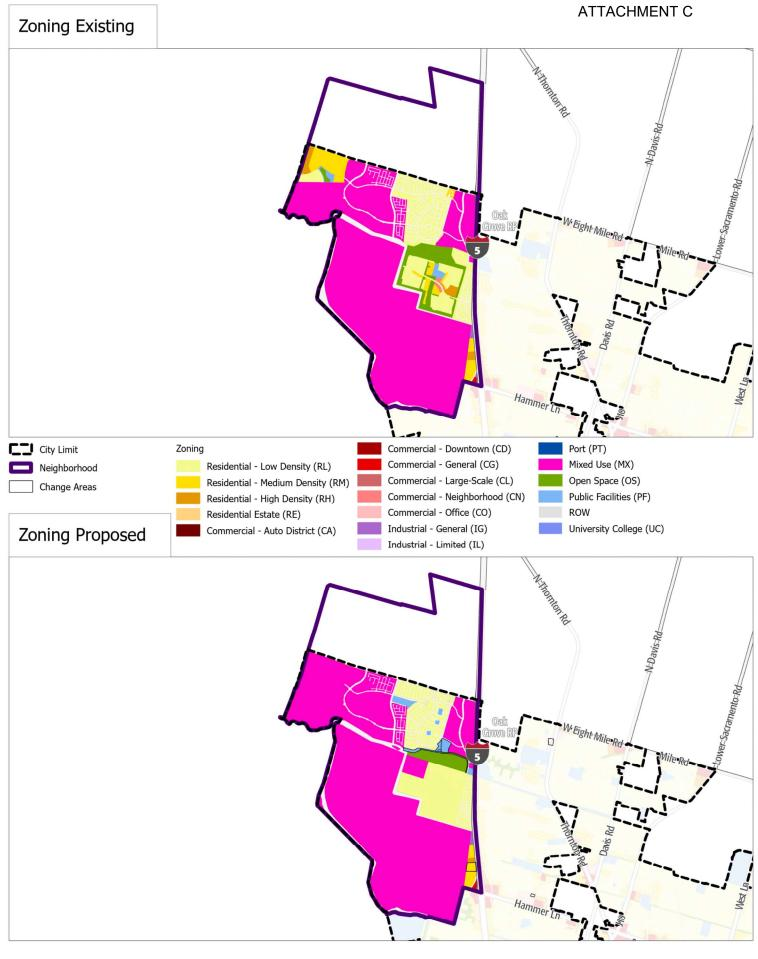


Zoning Maps with Changes (trackchange exhibit) Industrial Annex



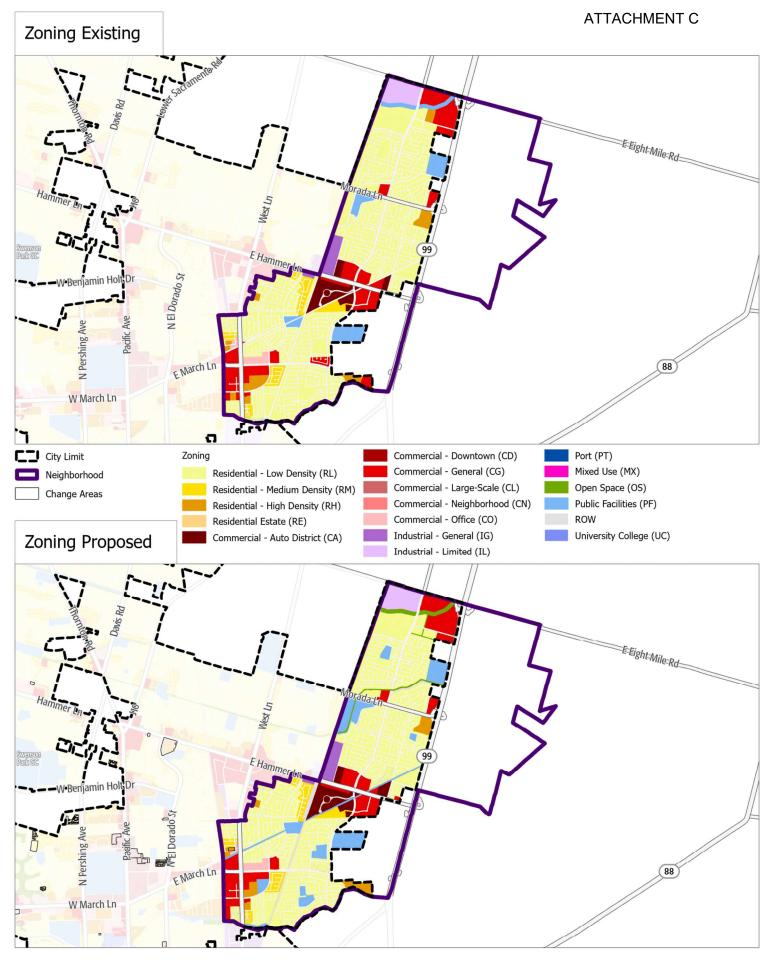


Zoning Maps with Changes (trackchange exhibit) North Stockton Annex



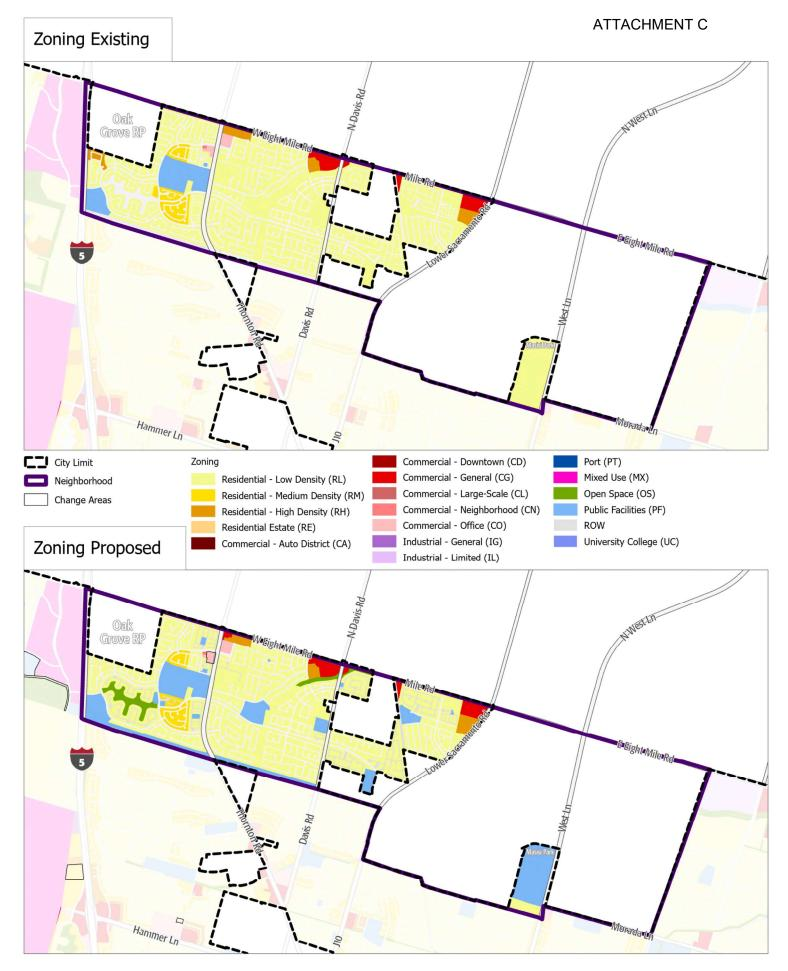
0 0.5 1 Miles

Zoning Maps with Changes (trackchange exhibit) Trinity/Northwest Stockton



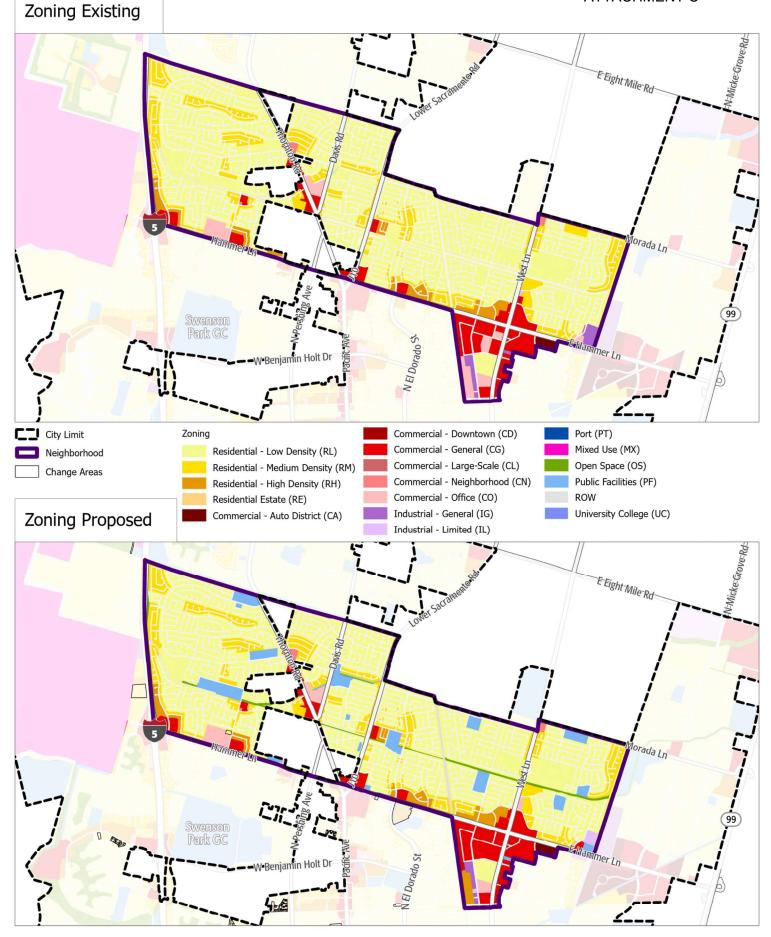


Zoning Maps with Changes (trackchange exhibit) Morada/ Holman Neighborhood



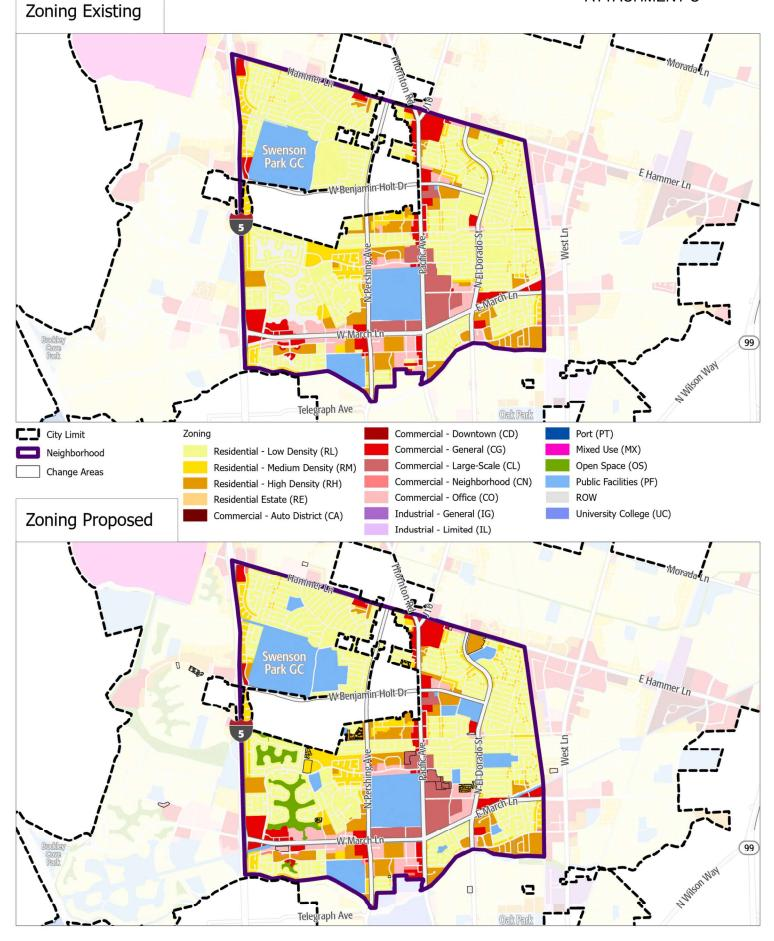


## ATTACHMENT C





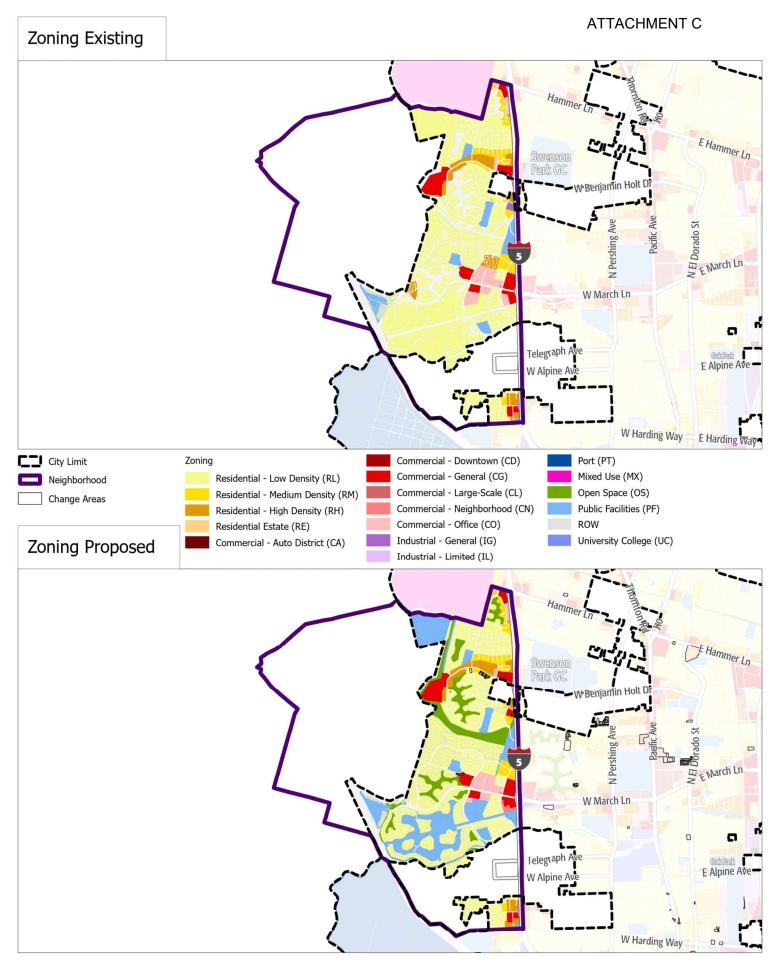
Zoning Maps with Changes (trackchange exhibit) Upper Hammer Lane/ Thornton Road



0 0.5

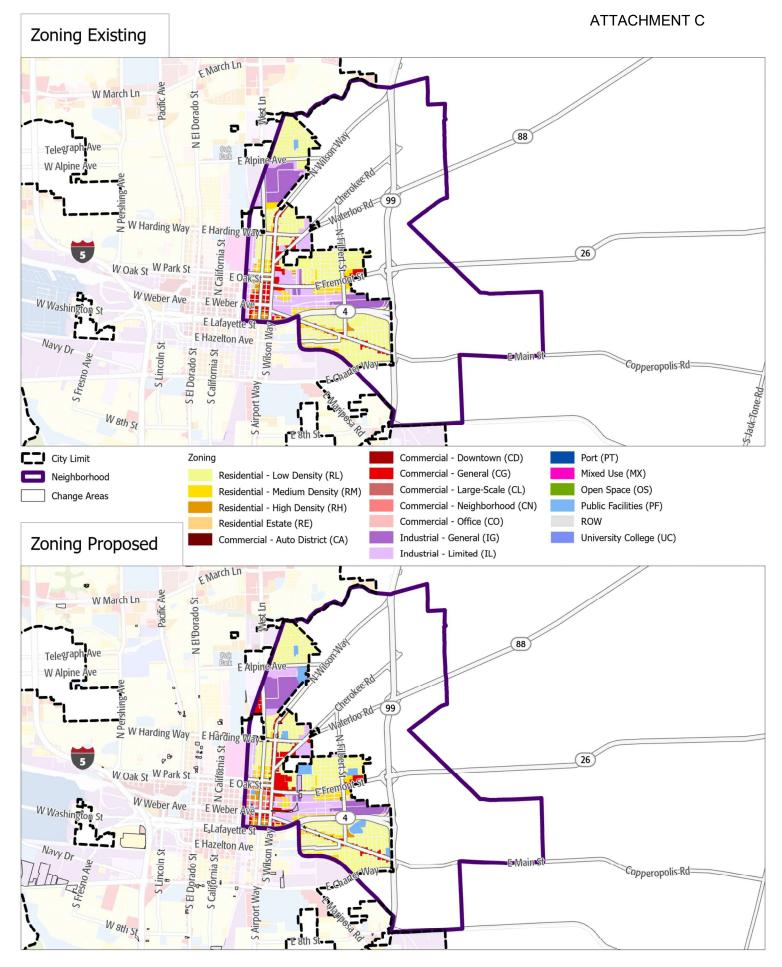
1

Zoning Maps with Changes (trackchange exhibit) Pacific Avenue/ Lincoln Village



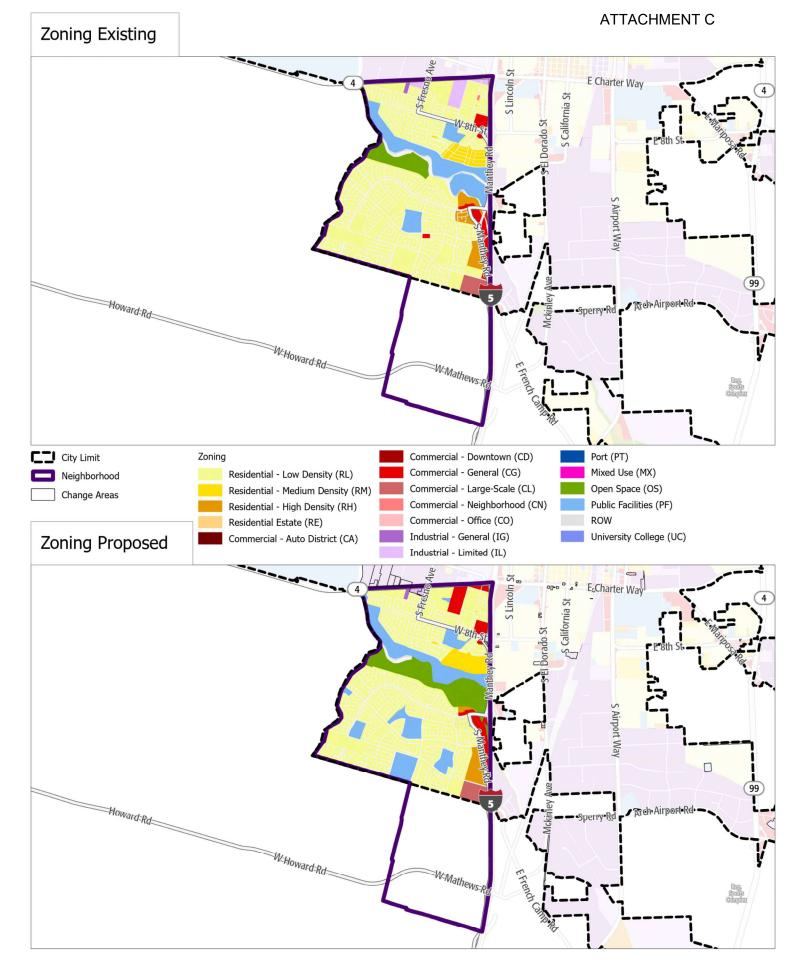


Zoning Maps with Changes (trackchange exhibit) Brookside/Country Club

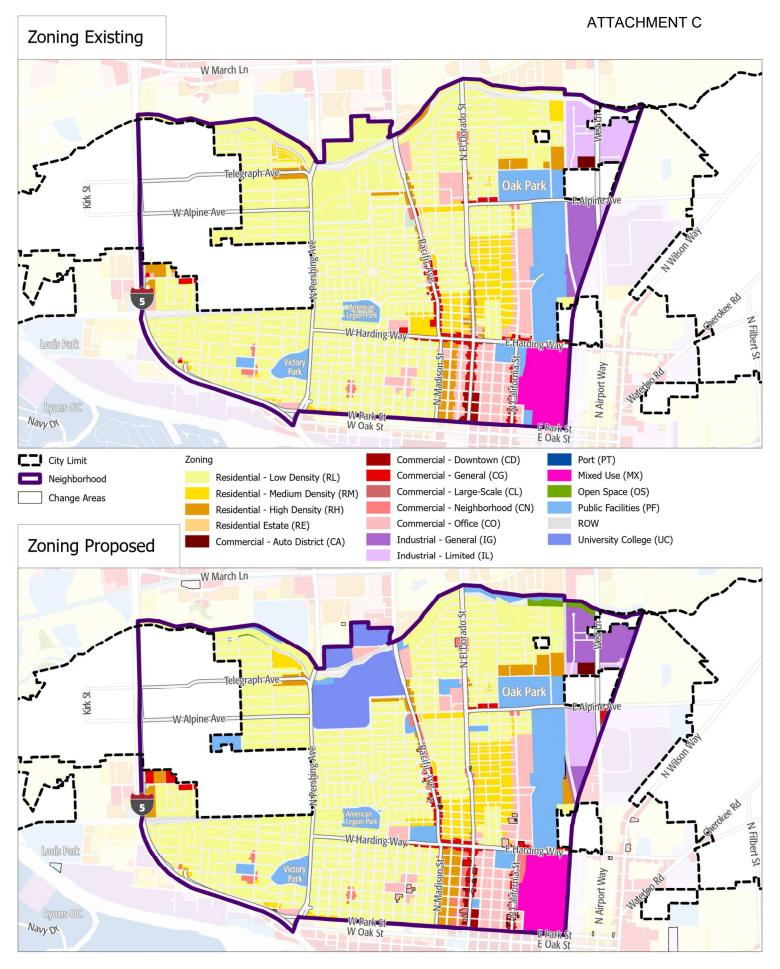




Zoning Maps with Changes (trackchange exhibit) East Stockton

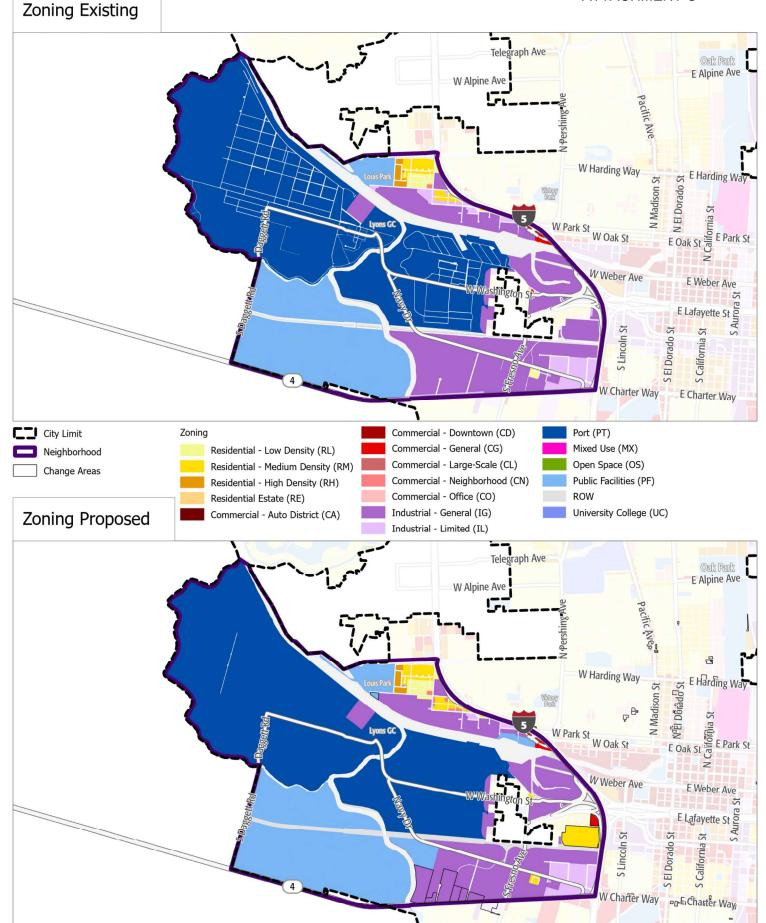




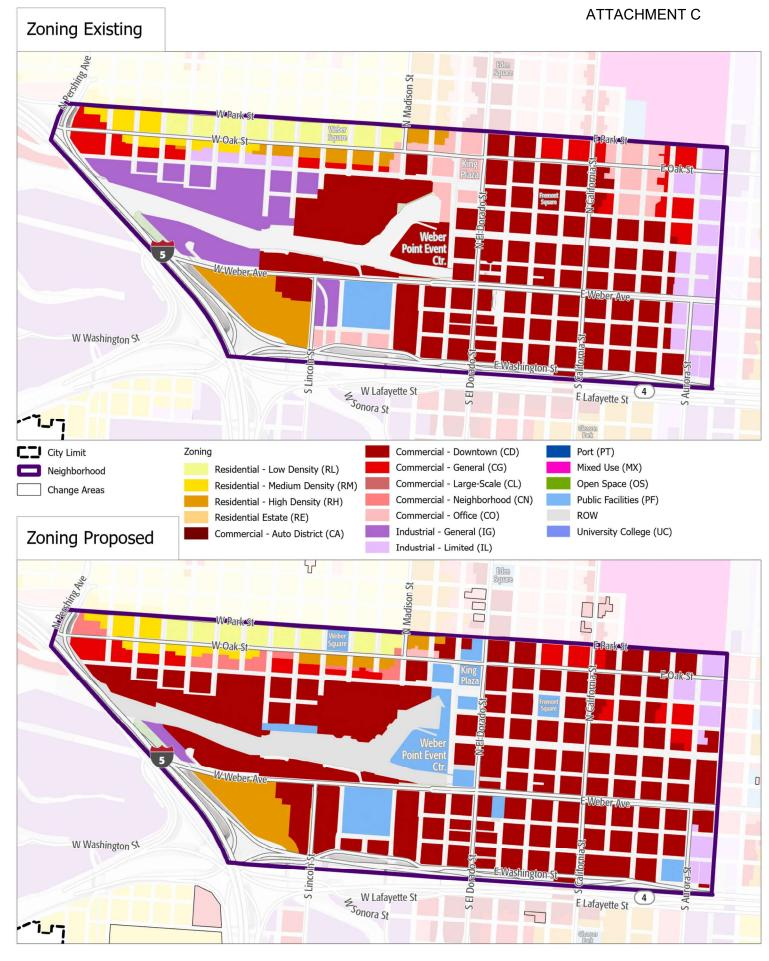




Zoning Maps with Changes (trackchange exhibit) Midtown

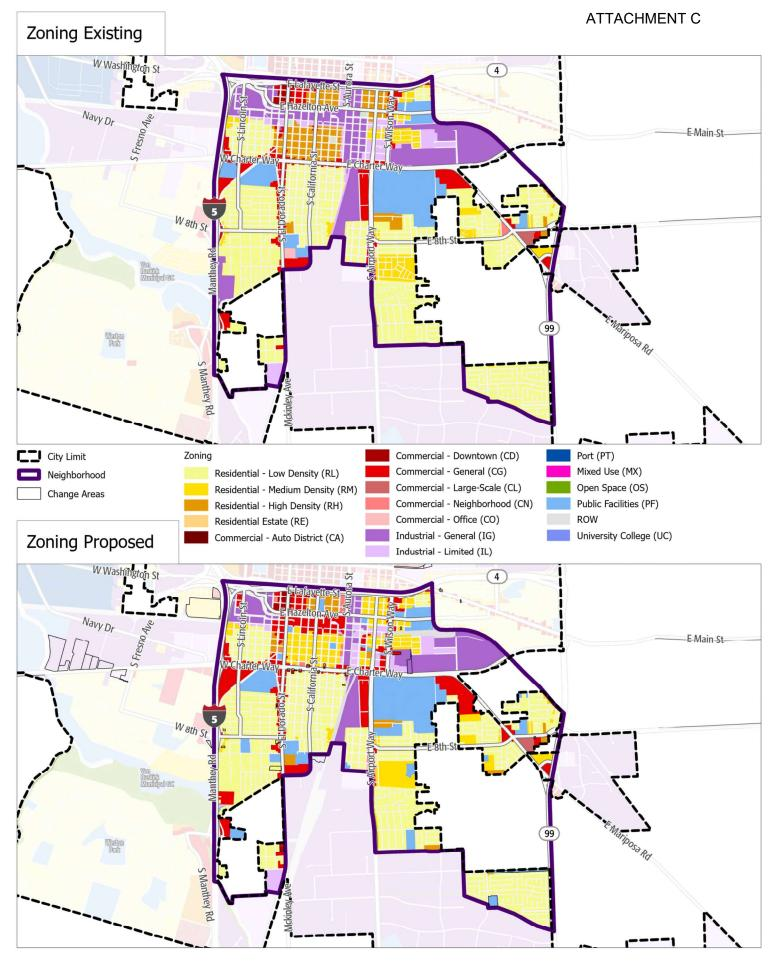


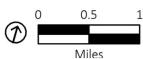






Zoning Maps with Changes (trackchange exhibit) Downtown





Zoning Maps with Changes (trackchange exhibit) South Stockton

