#### OWNER'S STATEMENT:

WE, THE UNDERSIGNED, HEREBY STATE THAT WE ARE ALL THE PARTIES HAVING RECORD TITLE INTEREST IN THE LANDS SUBDIVIDED AND SHOWN ON THIS FINAL MAP OF "TRACT NO. 3692, SUBDIVISIONS OF SAN JOAQUIN COUNTY, CANNERY PARK, UNIT NO. 9 - VILLAGE E2", CITY OF STOCKTON, CALIFORNIA AND WE HEREBY CONSENT TO THE PREPARATION AND FILING OF THIS FINAL MAP IN THE OFFICE OF THE COUNTY RECORDER OF SAN JOAQUIN COUNTY, CALIFORNIA.

WE ALSO OFFER THE REAL PROPERTY DESCRIBED BELOW, DEDICATED AS AN EASEMENT FOR PUBLIC PURPOSES, THE 10' EASEMENT FOR NON-POTABLE WATER, ALL PUBLIC UTILITY EASEMENTS, ALL SOUND WALL MAINTENANCE EASEMENTS, AND ALL STREET RIGHTS-OF-WAY, AND IN FEE TO THE CITY OF STOCKTON, LOT A (PUBLIC PARK), LOT B (WELL SITE), AND LOT C (WATER AND PEDESTRIAN ACCESS), ALL AS SHOWN ON THIS FINAL MAP.

OWNER: LGI HOMES - CALIFORNIA, LLC, A CALIFORNIA LIMITED LIABILITY COMPANY

Keith Scrabue

#### **NOTARY STATEMENT:**

A NOTARY PUBLIC OR OTHER OFFICER COMPLETING THIS CERTIFICATE VERIFIES ONLY THE IDENTITY OF THE INDIVIDUAL WHO SIGNED THE DOCUMENT TO WHICH THIS CERTIFICATE IS ATTACHED. AND NOT THE TRUTHFULNESS. ACCURACY, OR VALIDITY OF THAT DOCUMENT.

STATE OF CALIFORNIA COUNTY OF

ON September 38, 2021, BEFORE ME, Evan Licht

A NOTARY PUBLIC, PERSONALLY APPEARED KEIL SOLAGUE

WHO PROVED TO ME ON THE BASIS OF SATISFACTORY EVIDENCE TO BE THE PERSON WHOSE NAME IS SUBSCRIBED TO THE WITHIN INSTRUMENT, AND ACKNOWLEDGED TO ME THAT HE EXECUTED THE SAME IN HIS AUTHORIZED CAPACITY, AND THAT BY HIS SIGNATURE ON THE INSTRUMENT THE PERSON, OR THE ENTITY UPON BEHALF OF WHICH THE PERSON ACTED, EXECUTED THE INSTRUMENT.

I CERTIFY UNDER PENALTY OF PERJURY UNDER THE LAWS OF THE STATE OF CALIFORNIA THAT THE FOREGOING PARAGRAPH IS TRUE AND CORRECT.

SIGNATURE: EMAN WILL COMMISSION NUMBER: 2287642

PRINTED NAME: EVAN LILLY MY COMMISSION EXPIRES: May 5, 2023

PRINCIPAL COUNTY OF BUSINESS: Placer County

TRACT NO. 3692

SUBDIVISIONS OF SAN JOAQUIN COUNTY

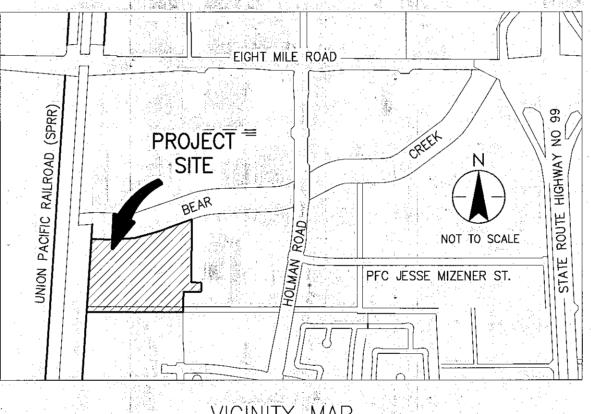
## **CANNERY PARK UNIT NO. 9 - VILLAGE E2**

BEING A SUBDIVISION OF A PORTION OF PARCEL 3 AS SHOWN ON THE PARCEL MAP FILED IN BOOK 24 OF PARCEL MAPS, PAGE 73, SAN JOAQUIN COUNTY RECORDS, LYING IN SECTION 1, TOWNSHIP 2 NORTH, RANGE 6 EAST, MOUNT DIABLO MERIDIAN,

CITY OF STOCKTON, SAN JOAQUIN COUNTY, CALIFORNIA



430 10th Street Modesto, CA 95354 Fax: 209.568.4478



VICINITY MAP

#### CITY CLERK'S STATEMENT:

THIS IS TO STATE THAT AT ITS REGULARLY HELD MEETING ON THE DAY OF CITY COUNCIL OF THE CITY OF STOCKTON, CALIFORNIA PER COUNCIL RESOLUTION NO. APPROVED THIS FINAL MAP OF "TRACT NO. 3692, SUBDIVISIONS OF SAN JOAQUIN COUNTY, CANNERY PARK, UNIT NO. 9 - VILLAGE E2," CITY OF STOCKTON, CALIFORNIA, AND ACCEPTED ON BEHALF OF THE PUBLIC FOR PUBLIC USE THE OFFER OF DEDICATION OF ALL PUBLIC UTILITY EASEMENTS, THE 10' EASEMENT FOR NON-POTABLE WATER, AND ALL SOUND WALL MAINTENANCE EASEMENTS, ALL AS SHOWN ON THIS FINAL MAP AND ACCEPTED THE OFFER OF DEDICATION OF ALL STREET RIGHTS-OF-WAY, LOT A (PUBLIC PARK), LOT B (WELL SITE), AND LOT C (WATER AND ACCESS), ALL SUBJECT TO SATISFACTORY COMPLETION OF IMPROVEMENTS THEREON OF SAID STREET RIGHTS-OF-WAY AND LOTS A, B, AND C, IN ACCORDANCE WITH CHAPTER 16, ARTICLE 6 OF THE STOCKTON MUNICIPAL CODE, AND ANY AMENDMENTS THERETO, APPLICABLE AT THE TIME OF APPROVAL OF THE TENTATIVE

ELIZA R. GARZA, CMC CITY CLERK

THIS FINAL MAP IS SUBJECT TO THE PROVISIONS OF A SUBDIVISION AGREEMENT RECORDED ON 20\_\_\_\_, AS DOCUMENT NO. SAN JOAQUIN COUNTY RECORDS.

D.D. SHEET NO. 28

#### SURVEYOR'S STATEMENT

THIS MAP WAS PREPARED BY ME OR UNDER MY DIRECTION AND IS BASED UPON A FIELD SURVEY IN CONFORMANCE WITH THE REQUIREMENTS OF THE SUBDIVISION MAP ACT AND LOCAL ORDINANCE AT THE REQUEST OF MATT ARNAIZ ON AUGUST, 2017. I HEREBY STATE THAT ALL THE MONUMENTS ARE OF THE CHARACTER AND OCCUPY THE POSITIONS INDICATED OR THAT THEY WILL BE SET IN THOSE POSITIONS BEFORE DECEMBER 31, 2022, AND THAT THE MONUMENTS ARE, OR WILL BE, SUFFICIENT TO ENABLE THE SURVEY TO BE RETRACED, AND THAT THIS FINAL MAP SUBSTANTIALLY CONFORMS TO THE CONDITIONALLY APPROVED TENTATIVE MAP.

DATED THIS \_ S DAY OF OCTOBER

RYAN VANCE, L.S. 8225 LICENSE EXPIRATION DATE: 06/30/23



#### CITY ENGINEER'S STATEMENT:

I, ERIC ALVAREZ, HEREBY STATE THAT I AM THE CITY ENGINEER OF THE CITY OF STOCKTON, CALIFORNIA, AND THAT I HAVE EXAMINED THIS FINAL MAP OF "TRACT NO. 3692, SUBDIVISIONS OF SAN JOAQUIN COUNTY, CANNERY PARK, UNIT NO. 9 - VILLAGE E2", CITY OF STOCKTON, CALIFORNIA AND THAT THE SUBDIVISION SHOWN HEREON IS SUBSTANTIALLY THE SAME AS IT APPEARED ON THE TENTATIVE MAP, AND ANY APPROVED ALTERATIONS THEREOF. I FURTHER STATE THAT THIS FINAL MAP COMPLIES WITH ALL THE PROVISIONS OF CHAPTER 16, ARTICLE 6 OF THE STOCKTON MUNICIPAL CODE, AND ANY AMENDMENTS THERETO, APPLICABLE AT THE TIME OF APPROVAL OF THE TENTATIVE MAP.

ERIC ALVAREZ, RCE 57830 CITY ENGINEER OF THE CITY OF STOCKTON COUNTY OF SAN JOAQUIN, STATE OF CALIFORNIA REGISTRATION EXPIRATION DATE: 06/30/2022



#### COUNTY SURVEYOR'S STATEMENT:

I, JAMES E. HART, HEREBY STATE THAT I HAVE EXAMINED THIS FINAL MAP OF "TRACT NO. 3692, SUBDIVISIONS OF SAN JOAQUIN COUNTY, CANNERY PARK, UNIT NO. 9 - VILLAGE E2", CITY OF STOCKTON, CALIFORNIA AND THAT THE SUBDIVISION SHOWN HEREON COMPLIES WITH ALL THE PROVISIONS OF CHAPTER 2 OF THE CALIFORNIA SUBDIVISION MAP ACT, AS AMENDED, AND THAT THIS FINAL MAP IS TECHNICALLY CORRECT.

DATED THIS 12Th DAY OF OCTOBER



RECORDER'S STATEMENT:

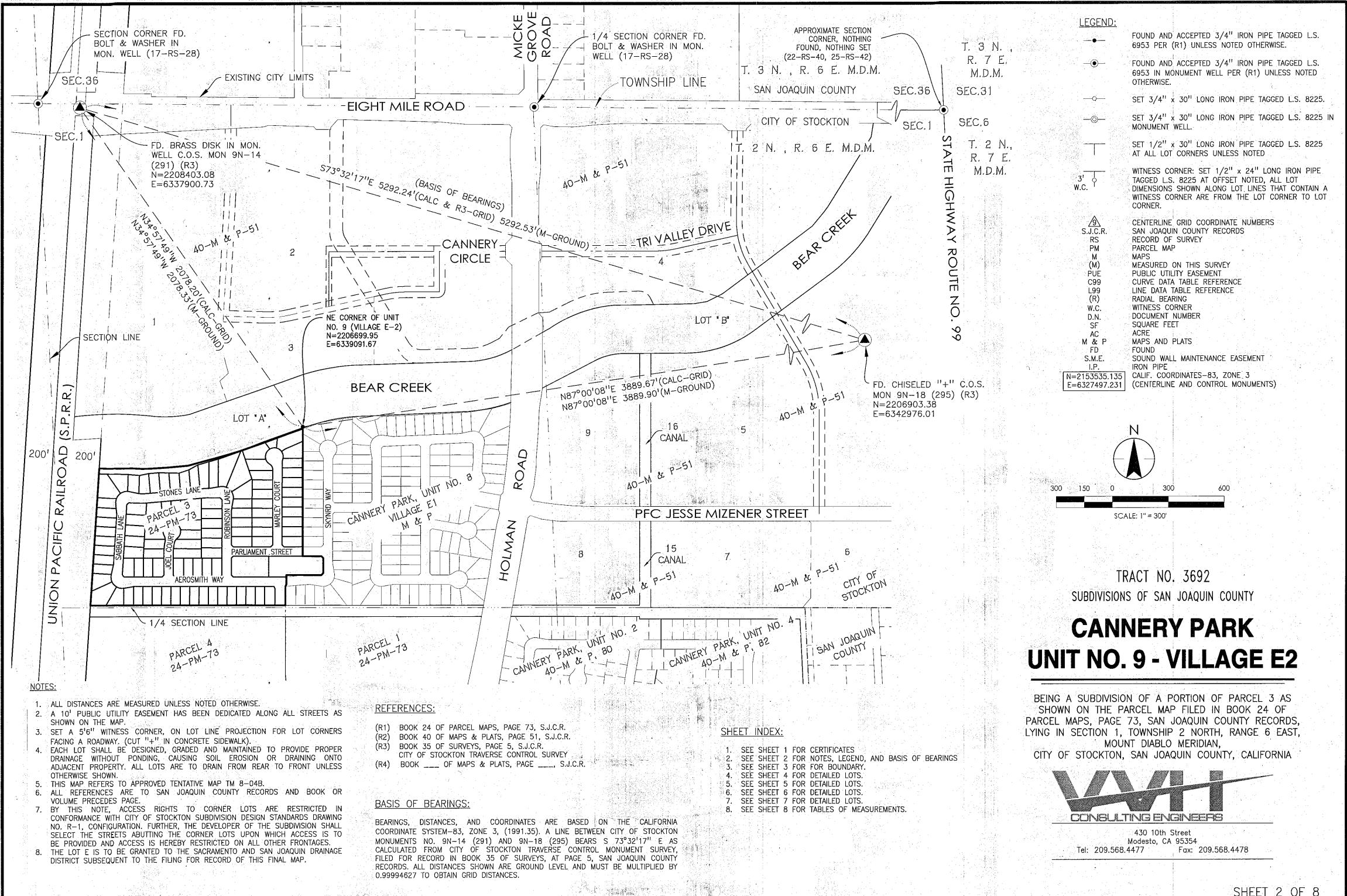
ΞD	THIS	•	DAY	OF			20	, A1	- '	N	۸.
	1					1 A 4 1 1 1					13

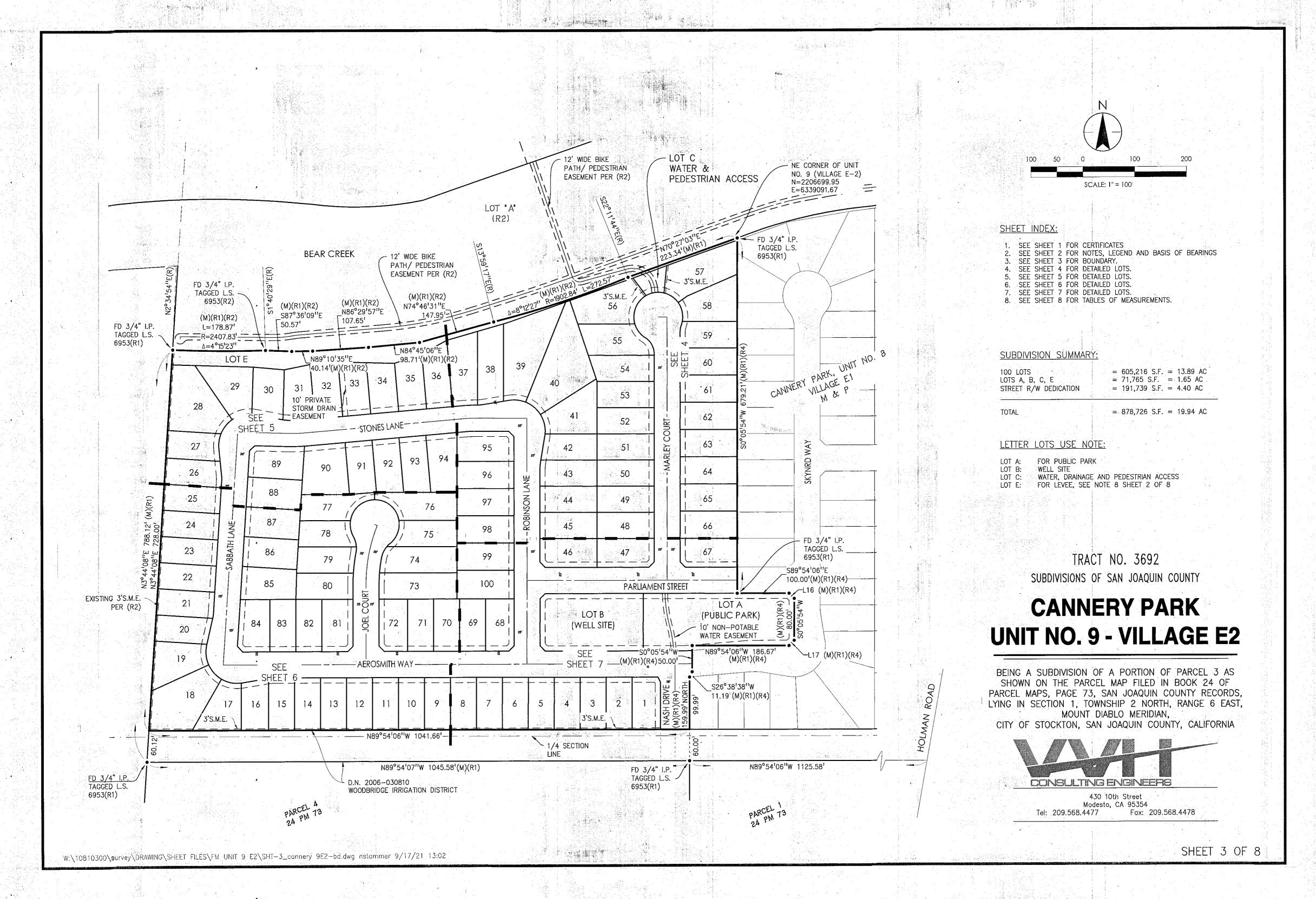
, AT THE REQUEST OF WH OF MAPS AND PLATS, AT PAGE

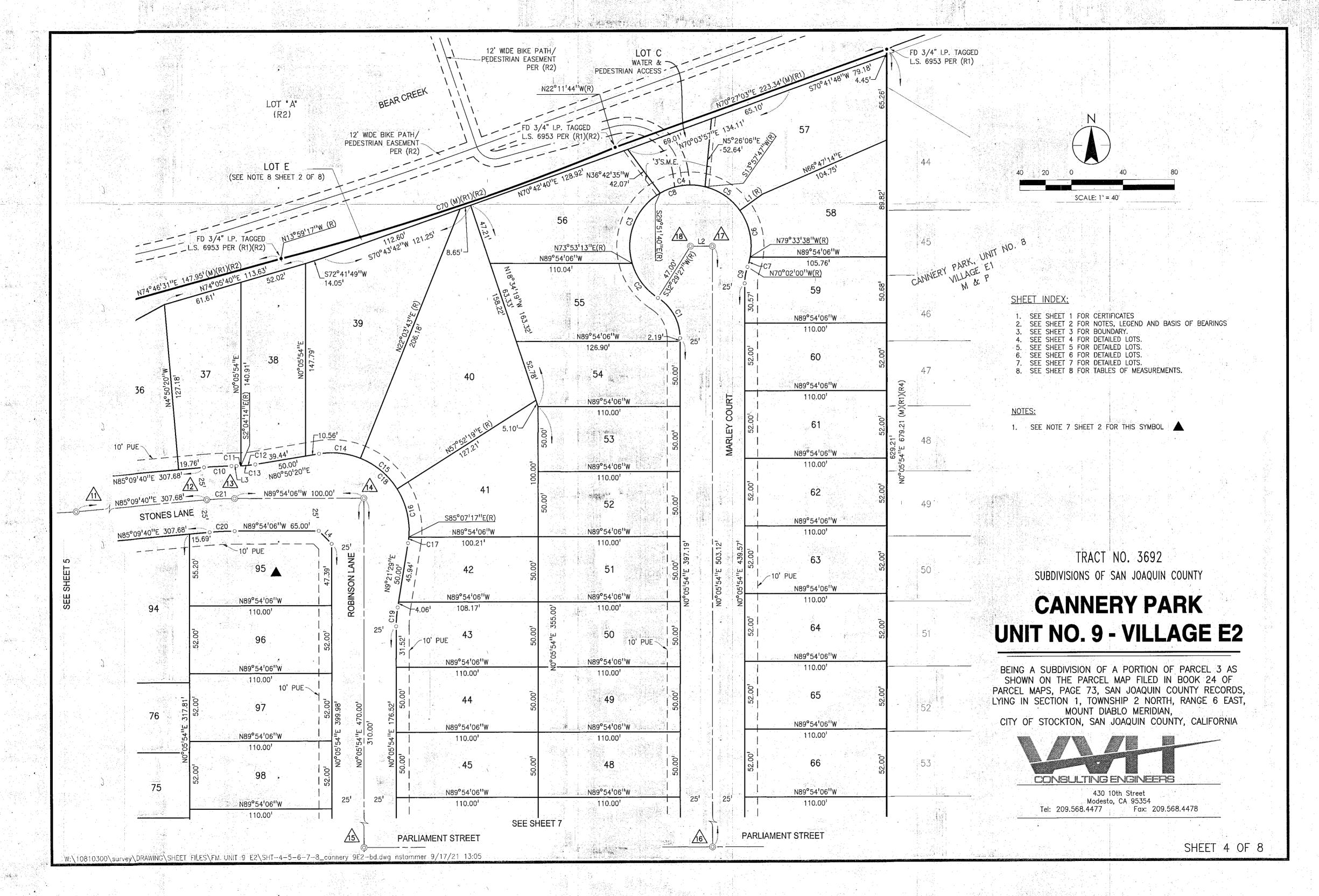
CONSULTING ENGINEERS FEE \$ \_\_\_\_

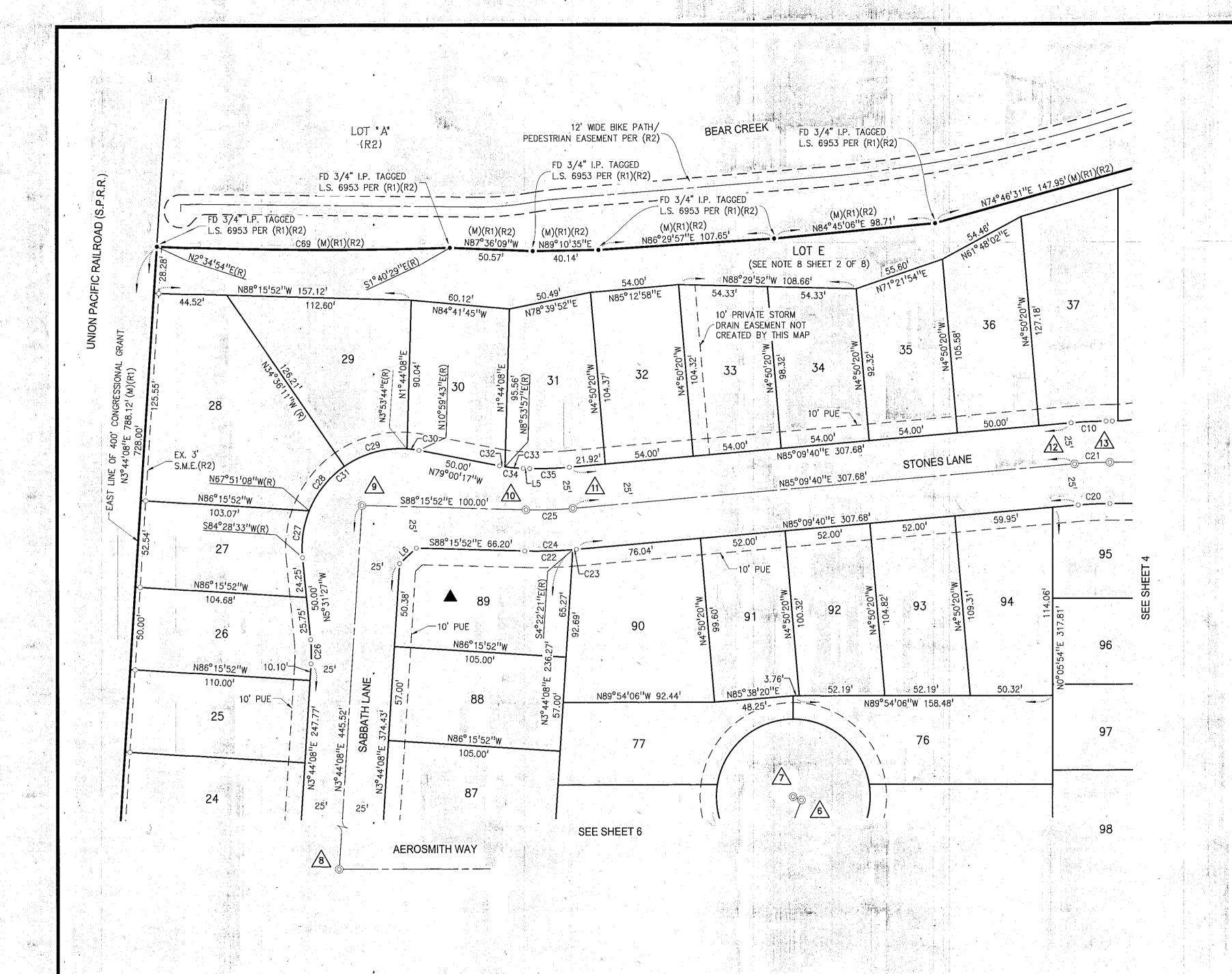
STEVE J. BESTOLARIDES ASSESSOR-RECORDER-COUNTY CLERK ASSISTANT/DEPUTY RECORDER

SHEET 1 OF 8



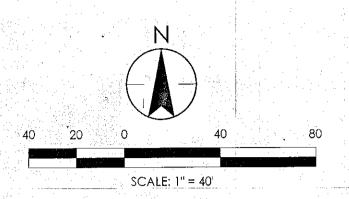






W:\10810300\survey\DRAWING\SHEET FILES\FM\_UNIT\_9\_E2\SHT\_4-5-6-7-8\_cannery 9E2-bd.dwg\_nstammer\_9/17/21\_13:06

测量率



### SHEET INDEX:

SEE SHEET 1 FOR CERTIFICATES
 SEE SHEET 2 FOR NOTES, LEGEND AND BASIS OF BEARINGS
 SEE SHEET 3 FOR BOUNDARY.
 SEE SHEET 4 FOR DETAILED LOTS.
 SEE SHEET 5 FOR DETAILED LOTS.
 SEE SHEET 6 FOR DETAILED LOTS.
 SEE SHEET 7 FOR DETAILED LOTS.
 SEE SHEET 8 FOR TABLES OF MEASUREMENTS.

#### NOTES

1. SEE NOTE 7 SHEET 2 FOR THIS SYMBOL 🛕

TRACT NO. 3692 SUBDIVISIONS OF SAN JOAQUIN COUNTY

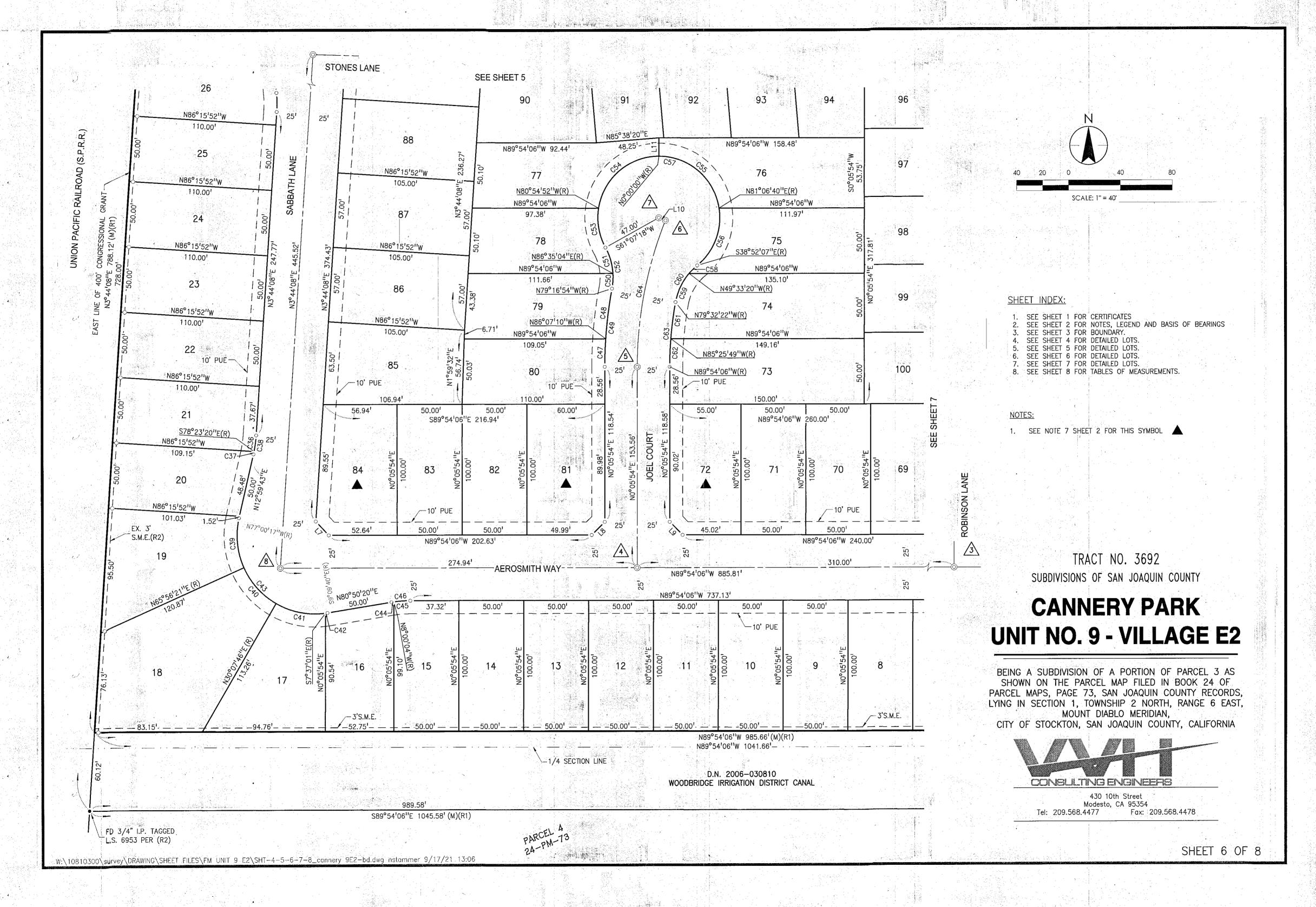
## CANNERY PARK UNIT NO. 9 - VILLAGE E2

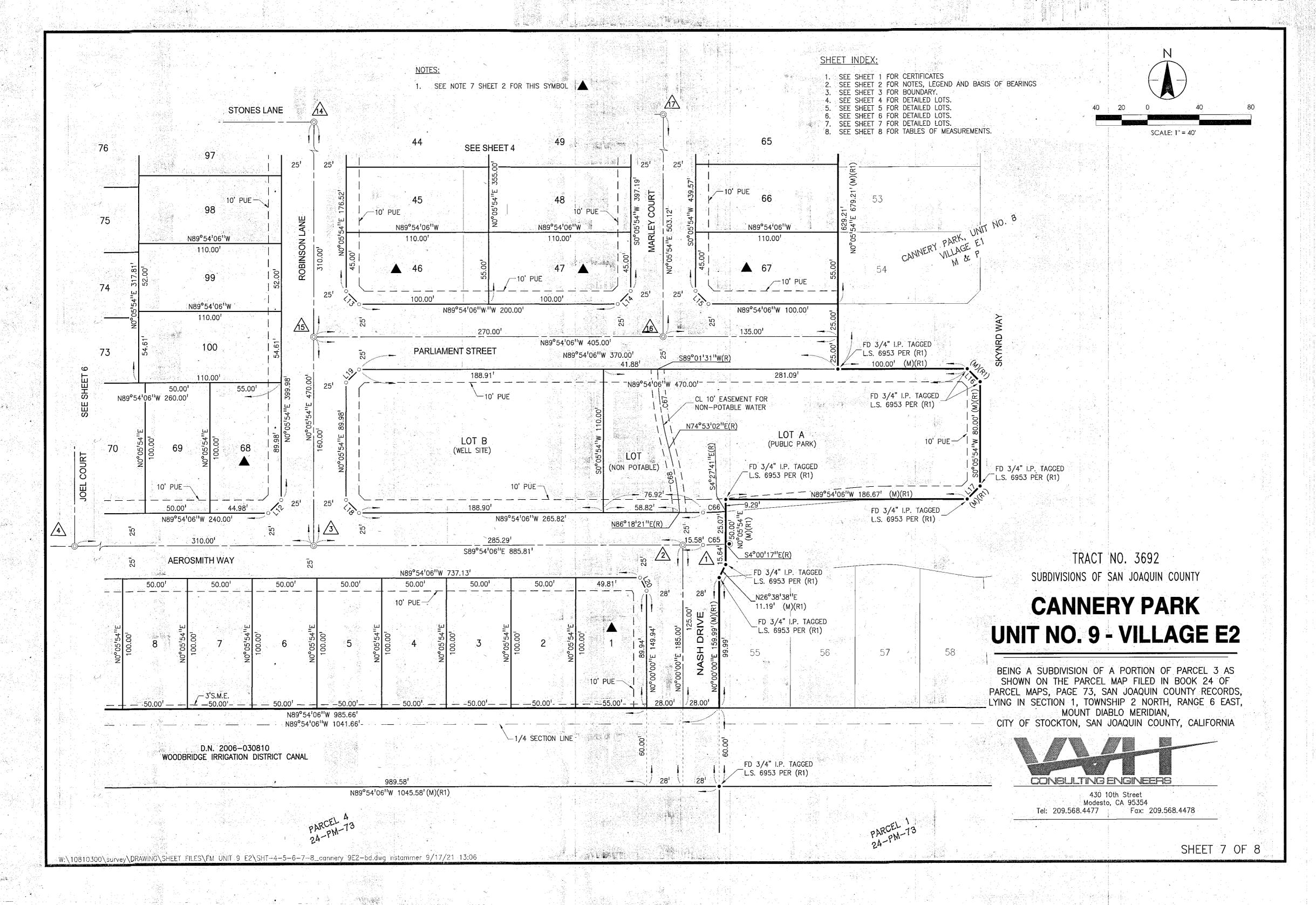
BEING A SUBDIVISION OF A PORTION OF PARCEL 3 AS SHOWN ON THE PARCEL MAP FILED IN BOOK 24 OF PARCEL MAPS, PAGE 73, SAN JOAQUIN COUNTY RECORDS, LYING IN SECTION 1, TOWNSHIP 2 NORTH, RANGE 6 EAST, MOUNT DIABLO MERIDIAN, CITY OF STOCKTON, SAN JOAQUIN COUNTY, CALIFORNIA



430 10th Street Modesto, CA 95354 Tel: 209.568.4477 Fax: 209.568.4478

SHEET 5 OF 8





LINE DATA TABLE						
LINE	BEARING	DISTANCE				
L1	N54°30'35"E	21.62'				
L2	N89°54'06''W	17.00'				
L3	N89°54'06''W	1.52'				
L4	S44°54'05"E	14.14'				
L5	S88°15'52''E	2.37 <sup>1</sup>				
L6	N47°44'08''E	13.89 <sup>1</sup>				
L7 -	N43°04'59''W	14.58 <sup>'</sup>				
L8	S45°05'54"W	14.17 <sup>1</sup>				
L9	N44°54'06''W	14.12'				
L10	N67°58'18"W	5.50'				
L11	N0°05'54''E	14.09'				
L12	S45°05'54''W	14.17 <sup>1</sup>				
L13	N44°54 06"W	14.14 <sup>1</sup>				
L14	\$45°05'54"W	14.14 <sup>1</sup>				
L15	N44°54'06''W	14.14 <sup>1</sup>				
L16	S44°54'06''E	14.14				
L17	S45°05'54''W	14.14 <sup>1</sup>				
L18	N44°54'06''W	14.17 <sup>1</sup>				
L19	N45°05'54"E	14.14				
L20	S26°29'11''E	11.25				

	CURVE DATA TABLE						
	CURVE	DELTA	RADIUS	LENGTH	CH.BEARING	CHORD	
ſ	C1	57°36'27''	37.00 <b>'</b>	37.20'	S28°42'19"E	35.65 <sup>1</sup>	
	C2	41°23'46''	47.00 <sup>1</sup>	33.96'	S36°48'40''E	33.22 <sup>1</sup>	
	C3	76°15'07''	47.00'	62.55 <sup>1</sup>	S22°00'47''W	58.03'	
	C4	43°49'27''	47.00¹	35.95'	S82°03'03''W	35.08'	
	C5	40°32¹48¹¹	47.00¹	33.26¹	N55°45'49''W	32.57'	
	C6	45°55'47''	47.00¹	37.68¹	N12°31'31''W	36.68¹	
ľ	<b>C7</b>	9°31'38''	47.00'	7.81 <sup>1</sup>	N15°12'11"E	7.81 <sup>1</sup>	
	C8	257°28'33''	47.00¹	211.21	N71°13'43"E	73.321	
ľ	C9	19°52'06"	37.00¹	12.83 <sup>1</sup>	N10°01'57"E	12.77 <sup>1</sup>	
	C10	4°56¹14''	275.00 <sup>1</sup>	23.70¹	S87°37'47''W	23.691	
	C11	2°10'08''	90.001	3.41 <sup>1</sup>	S89°00'50"W	3.41 <sup>1</sup>	
	C12	7°05'26''	90.00 <sup>i</sup>	11.14 <sup>1</sup>	S84°23'03"W	11.13 <sup>1</sup>	
	C13	9°15'34''	90.00	14.55 <sup>1</sup>	N85°28'07''E	14.53 <sup>1</sup>	
	C14	31°13'23"	60.00'	32.70 <sup>i</sup>	N83°32'59''W	32.291	
	C15	35°48'36"	60.00'	37.50¹	S50°01'59"E	36.891	
	C16	37°00'24"	60.00 <b>'</b>	38.75 <sup>1</sup>	N13°37'29''W	38.081	
	C17	4°28 <sup>'</sup> 46''	60.00 <b>'</b>	4.69 <sup>1</sup>	N7°07'06''E	4.69'	
	C18	108°31'09"	60.00'	113.64 <sup>1</sup>	S44°54'06"E	97.40 <sup>1</sup>	
	C19	9°15'35"	90.001	14.54 <sup>1</sup>	N4°43'42"E	14.53'	
	C20	4°56¹14'¹	225.00	19.39¹	N87°37'47''E	19.38 <sup>i</sup>	
	C21	4°56'14''	250.00 <sup>1</sup>	21.54 <sup>1</sup>	S87°37'47''W	21.54 <sup>1</sup>	
	C22	6°06'29''	275.00 <sup>1</sup>	29.321	N88°40¹54¹¹E	29.30¹	
	C23	0°27'59' <sup>1</sup>	275.00 <sup>1</sup>	2.24	N85°23'40"E	2.24'	
	C24	6°34'28''	275.00 <sup>1</sup>	31.56 <sup>1</sup>	N88°26¹54¹¹E	31.54 <sup>1</sup>	
	C25	6°34'28''	250.00 <sup>1</sup>	28.69¹	N88°26¹54¹¹E	28.67	
	C26	9°15'35''	90.00'	14.54 <sup>1</sup>	S0°53 <sup>1</sup> 39 <sup>11</sup> E	14.53	
	C27	27°40'19''	60.00 <b>'</b>	28.98¹	S8°18'43''W	28.70¹	
	C28	33°14'57''	60.00 <sup>1</sup>	34.82 <sup>1</sup>	S38°46'21"W	34.33 <sup>1</sup>	
	C29	38°29'56''	60.00 <b>'</b>	40.32 <sup>1</sup>	N74°38'46''E	39.56'	
	C30	7°05'58''	60.00	7.43 <sup>1</sup>	N82°33'17''W	7.43'	
	C31	106°31'10''	60.00 <b>'</b>	111.55 <sup>1</sup>	N47°44¹08¹¹E	96.16'	
	C32	2°05 <sup>1</sup> 46 <sup>11</sup>	90.001	3.29 <sup>1</sup>	N80°03'10''W	3.29'	
	C33	7°09'49''	90.001	11.25	N84°40'58''W	11.25¹	
	C34	9°15'35''	90.00'	14.54 <sup>1</sup>	S83°38'05"E	14.53 <sup>1</sup>	
	C35	6°34'28''	225.00¹	25.821	S88°26'54''W	25.80'	
	C36	7°52¹32¹¹	90.00	12.37 <sup>1</sup>	S7°40 <sup>1</sup> 24 <sup>11</sup> W	12.36'	
Γ	C37	1°23'03"	90.00'	2.17¹	S12°18'11"W	2.17'	

	CURVE DATA TABLE					
	CURVE	DELTA	RADIUS	LENGTH	CH.BEARING	CHORD
•	C38	9°15′35′′	90.001	14.54	N8°21'55''E	14.53 <sup>1</sup>
27.4	C39	37°03'22"	60.00'	38.80¹	S5°31'58''E	38.13 <sup>1</sup>
	C40	35°48'35"	60.00'	37.50 <sup>1</sup>	S41°57'56"E	36.89¹
٠.	C41	37°44'47"	60.00'	39.53 <sup>1</sup>	S78°44'38''E	38.821
	C42	1°32'39''	60.00 <sup>1</sup>	1.62 <sup>1</sup>	N81°36'39"E	1.62 <sup>1</sup>
	C43	112°09¹23'¹	60.00 <sup>1</sup>	117.45 <sup>1</sup>	N43°04'59''W	99.58¹
."	C44	1°09'36"	90.00'	1.82'	N81°25'08"E	1.82¹
Ē	C45	8°05'58''	90.00'	12.72 <b>'</b>	N86°02'55"E	12.71 <sup>1</sup>
	C46	9°15'34"	90.00'	14.54 <sup>1</sup>	S85°28'07''W	14.53'
	C47	3°46'56''	325.00'	21.45 <sup>1</sup>	S1°59'22''W	21.45 <sup>1</sup>
	C48	6°50'16''	325.00¹	38.79 <sup>1</sup>	S7°17 <sup>1</sup> 58 <sup>11</sup> W	38.76¹
	C49	10°37'12''	325.00'	60.24 <sup>1</sup>	S5°24'30''W	60.15'
	C50	14°08'02''	47.00 <b>'</b>	11.59'	S3°39'05''W	11.56¹
	C51	25°27'46''	47.00 <sup>'</sup>	20.891	N16°08'49"W	20.72'
,	C52	39°35'48''	47.00'	32.48¹	N9°04'48''W	31.84¹
:	C53	37°57'50''	47.00 <b>'</b>	31.14 <sup>1</sup>	S9°53'47"E	30.58'
**.	C54	80°54'52''	47.00 <b>'</b>	66.37 <sup>1</sup>	S49°32'34''W	60.99'
	C55	81°06'40''	47.00'	66.54	N49°26'40''W	61.12'
	C56	60°01'14''	47.00'	49.241	N21°07'17"E	47.01 <sup>1</sup>
	C57	260°00'36"	47.00 <b>'</b>	213.29 <sup>1</sup>	S78°52'24"E	72.00 <sup>1</sup>
	C58	10°41'14''	47.00'	8.77'	N45°47'17''E	8.75
	C59	29°59'02''	47.00 <b>'</b>	24.59¹	N25°27'09"E	24.321
,	C60	40°40'16"	47.00 <sup>1</sup>	33.36 <sup>1</sup>	N30°47'46''E	32.67¹
- :	C61	5°53'27"	275.00'	28.28'	N7°30'55''E	28.26'
	C62	4°28'17''	275.00'	21.46'	N2°20'02''E	21.45'
	C63	10°21'44''	275.00'	49.74 <sup>1</sup>	N5°16'46''E	49.67'
	C64	21°55'48''	300.00'	114.83	N11°03'48''E	114.13'
	C65	4°00'17''	250.00'	17.47¹	N87°59¹52¹¹Ē	17.47 <sup>1</sup>
	C66	4°27'41"	225.00'	17.52¹	N87°46'09''E	17.52 <sup>1</sup>
	C67	14°08'30"	250.00'	61.70 <sup>1</sup>	S8°02'44''E	61.55 <sup>'</sup>
	C68	11°25'19''	250.00¹	49.841	N9°24'19''W	49.76'
	C69	4°15'23''	2407.83'	178.88'	S89°32'48''E	178.84'
,	C70	8°12'27''	1902.84 <sup>1</sup>	272.57 <sup>1</sup>	N71°54 <sup>1</sup> 29''E	272.34

		LULA	KEA TABLE	11	LUI A	KEA JABLE
	: :	LOT	SF		LOT	SF
		į	5466		: 38	7232
	1.00mm	2	5000	5 <b>.</b>	39	12857
		3	5000		40	14137
		-4	5000		41	7552
		5	5000.		42	5205
		6	5000		43	5488
		7	5000		44	5500
	e di M	. 8	5000		45	5500
		9	5000		46	6000
	(1) Jan	10	5000		47	6000
		_11	5000	<i>P</i>	48	5500
		12	5000		49	5500
		13	5000		50	5500
	. 560	14	5000		51	5500
		15	4996	.:.	52	5500
		16	5002	14.	53	5500
		17	6286		54	5922
		18	11201		55	7275
	·/ ·	19	6993		56	8505
-		20	5255		57	9525
		21	5497		58	7151
		22	5500	:	59	5541
		23	5500		60	5720
	٠.	24	5500	1	61	5720
		25	5500		62	5720
		26	5412		63	5720
	77	27	5341		64	5720
		28	11362		65	5720
		29	7338		66	5720
		30	5557		67	6000
		31	5607	:	68	5450
		32	5635		69	5000
		33	5471	e,	70	5000
		34	5147		71	5000
-		35	5343		72	5450
		36	5819	:	73	7494
		37	7227		74	7245

		LOT A	REA TABLE	
		LOT	SF	
		75	5892	
		76	7124	
		77	5809	
		78	5155	
		79	5524	-
		80	5464	ι
		81	5950	
	N.	82	5000	
		83	5000	-
	i i	84	5955	
	:	85	6366	
		86	5985	
_		87	5985	
1	+ #	88	5985	
_	74.	89	6465	
		90	8173	•
		91	5191	
_		92	5334	
		93	5567	
_		94	6147	
		95	6234	
-		96	5720	
		97	5720	
		98	5720	
		99	5720	
	X	100	6007	
-		Α	29949	
		В	21780	
		С	2208	
		E	17828	
	. '			

	CENTER LINE GRID COORDINATES					
	Point #	NORTHING	EASTING			
	1 37	2205885.98	6338986.15			
	2	2205886.00	6338970.57			
	3	2205886.49	6338685.29			
	4	2205887.03	6338375.31			
·	5	2206040.58	6338375.57			
	6	2206152.58	6338397.47			
Ì	7	2206154.64	6338392.37			
	8	2205887.50	6338100.39			
	9	2206332.05	6338129.42			
- ·	10	2206329.02	6338229.36			
	11	2206329.80	6338258.02			
	12	2206355.75	6338564.59			
	13	2206356.64	6338586.12			
·	14	2206356.47	6338686.10			
	15	2206046.49	6338685.57			
	16	2206046.03	6338955.56			
	17	2206549.12	6338956.43			
	18	2206549.15	6338939.43			

TRACT NO. 3692 SUBDIVISIONS OF SAN JOAQUIN COUNTY

# CANNERY PARK UNIT NO. 9 - VILLAGE E2

BEING A SUBDIVISION OF A PORTION OF PARCEL 3 AS SHOWN ON THE PARCEL MAP FILED IN BOOK 24 OF PARCEL MAPS, PAGE 73, SAN JOAQUIN COUNTY RECORDS, LYING IN SECTION 1, TOWNSHIP 2 NORTH, RANGE 6 EAST, MOUNT DIABLO MERIDIAN,

CITY OF STOCKTON, SAN JOAQUIN COUNTY, CALIFORNIA



430 10th Street

Modesto, CA 95354

Tel: 209.568.4477 Fax: 209.568.4478